APPALACHIAN POWER COMPANY BEFORE THE VIRGINIA STATE CORPORATION COMMISSION CASE NO. PUR-2023-00024

APPLICATION FOR APPROVAL AND CERTIFICATION OF ELECTRICAL TRANSMISSION LINE

Stuart Area 138-kV Transmission Improvements Project

VOLUME 1 OF 4 PART 2 of 2

Exhibits 8 through 38

July 2023

VOLUME 1, PART 1 OF 2 - Application, Testimony, Response to Guidelines, and Exhibits 1 through 7

LIST OF EXHIBITS, MAPS AND ATTACHMENTS

GLOSSARY OF TERMS AND ABBREVIATIONS

EXECUTIVE SUMMARY

APPLICATION

TESTIMONY

Direct Testimony of Nicolas C. Koehler, P.E. (Project Need)

Direct Testimony of Mary Jane L. McMillen, P.E. (Transmission Line Engineering)

Direct Testimony of James K. Bledsoe, P.E. (Substation Engineering)

Direct Testimony of Xin Liu, P.E. (Electromagnetic Fields)

Direct Testimony of Anastacia Santos (Environmental Analysis and Route

Review)

RESPONSE TO GUIDELINES

Section I:	Necessity for the Proposed Project
------------	------------------------------------

- Section II: Description of the Proposed Project
- Section III: Impact of Line on Scenic, Environmental, and Historic Features
- Section IV: Health Aspects of Electromagnetic Fields ("EMF")

Section V: Notice

EXHIBITS 1 THROUGH 7

VOLUME 1, PART 2 OF 2 – Exhibits 8 through 38

EXHIBITS 8 THROUGH 38

VOLUME 1, PART 1 OF 2

EXHIBITS

- 1 STUART AREA MAP
- 2 PUBLIC NOTICE MAP
- 3 PROJECT OVERVIEW MAP
- 4 AEP TRANSMISSION PLANNING CRITERIA AND GUIDELINES FOR END-OF-LIFE AND OTHER ASSET MANAGEMENT NEEDS
- 5 CONSTRUCTION SEQUENCE DRAWINGS
- 6 TRANSMISSION LINE CIRCUIT CONFIGURATION DRAWINGS
- 7 COMPONENT 1 GIS CONSTRAINTS MAP

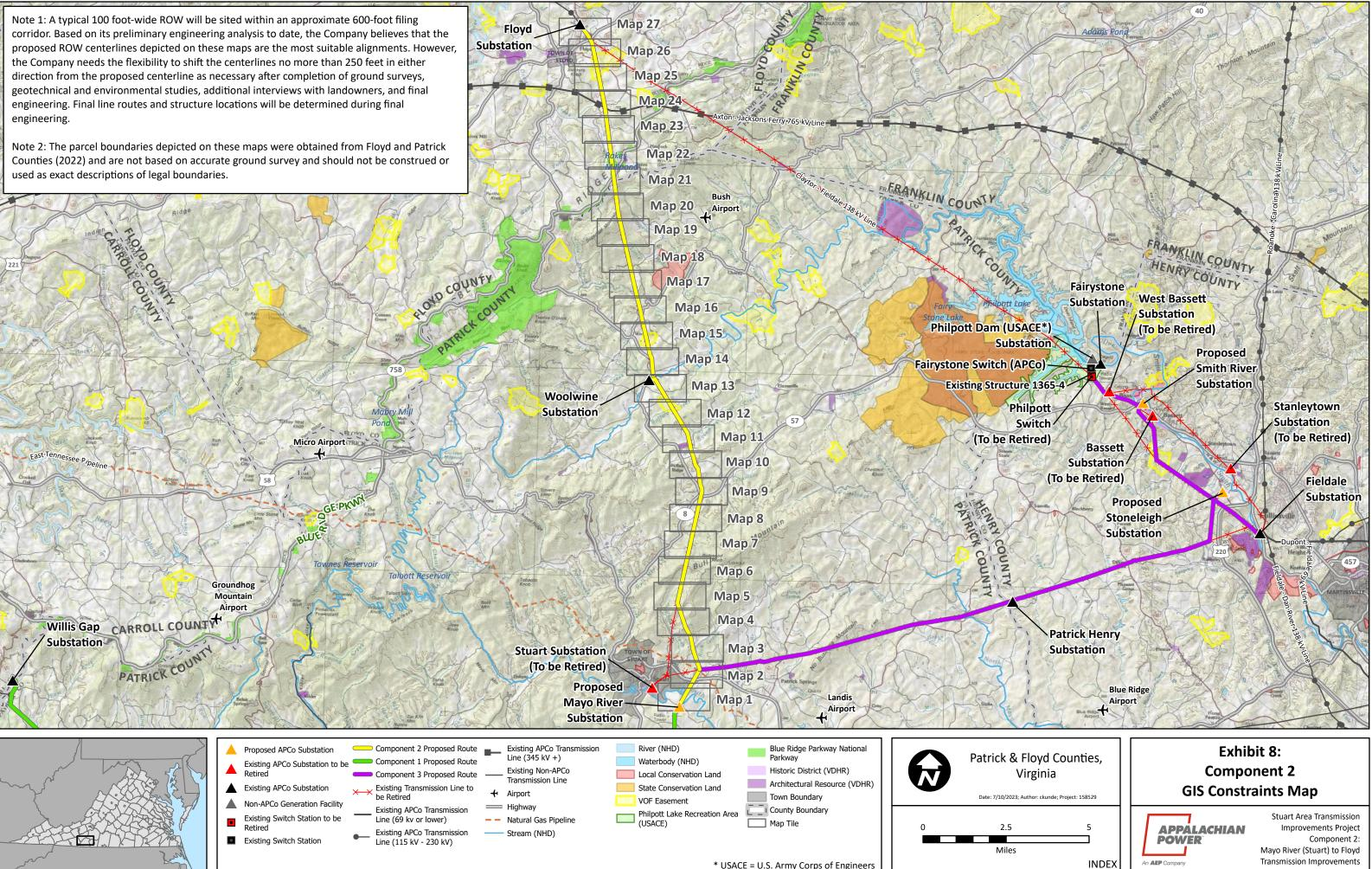
VOLUME 1, PART 2 OF 2

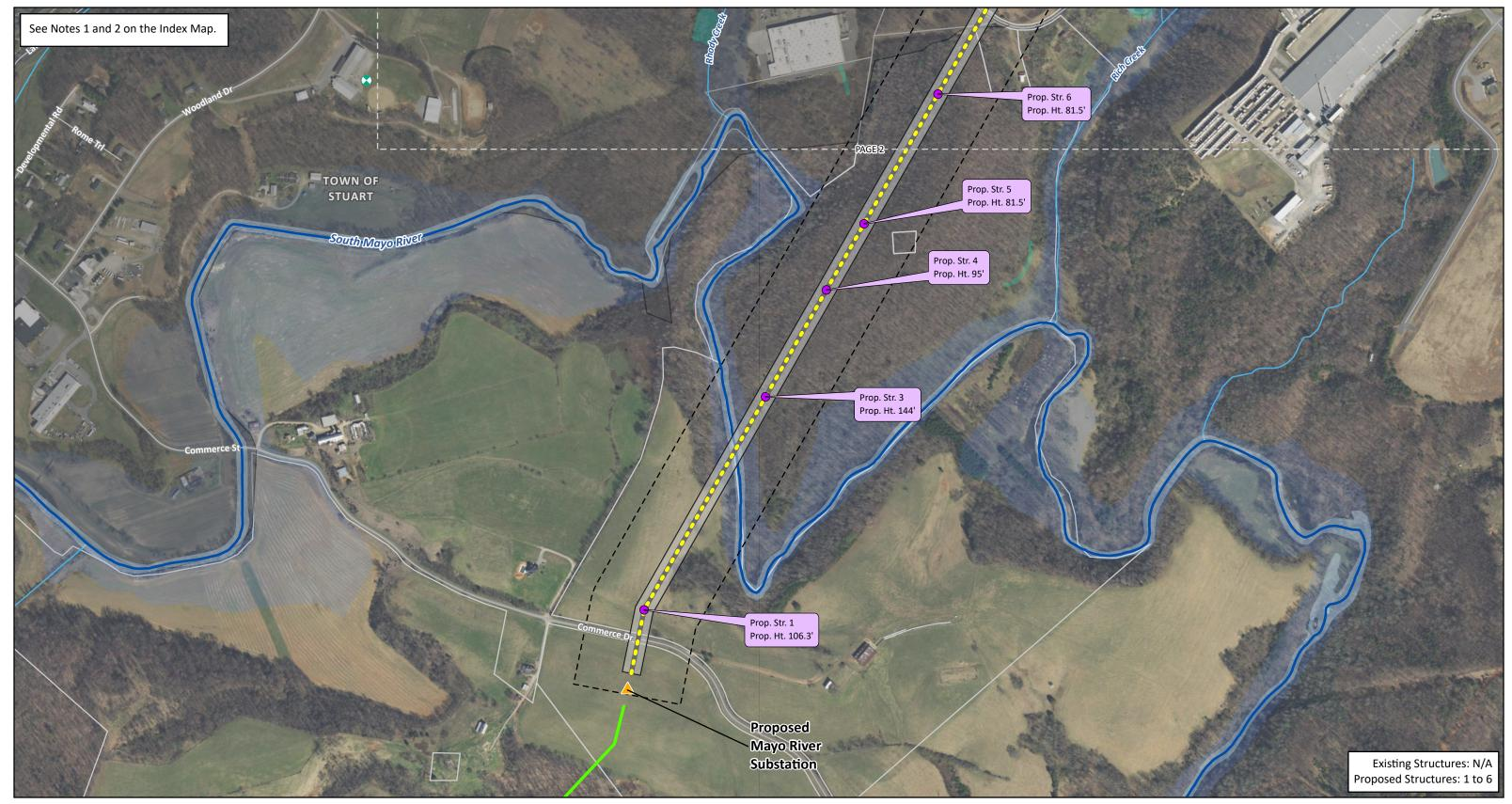
- 8 COMPONENT 2 GIS CONSTRAINTS MAP
- 9 COMPONENT 3 GIS CONSTRAINTS MAP
- 10 PROPOSED 138-KV STEEL H-FRAME (SINGLE CIRCUIT)
- 11 PROPOSED 138-KV STEEL THREE-POLE RUNNING ANGLE (SINGLE CIRCUIT)
- 12 PROPOSED 138-KV STEEL THREE-POLE DEAD-END (SINGLE CIRCUIT)
- 13 PROPOSED 138-KV STEEL MONOPOLE WITH BRACED POSTS (SINGLE CIRCUIT)
- 14 PROPOSED 138-KV STEEL MONOPOLE RUNNING ANGLE (SINGLE CIRCUIT)
- 15 PROPOSED 138-KV GUYED STEEL MONOPOLE DEAD-END (SINGLE CIRCUIT)
- 16 PROPOSED 138-KV STEEL MONOPOLE DEAD-END (SINGLE CIRCUIT)
- 17 PROPOSED 138-KV STEEL MONOPOLE TANGENT WITH DAVIT ARMS (DOUBLE CIRCUIT)
- 18 PROPOSED 138-KV STEEL MONOPOLE DEAD-END WITH DAVIT ARMS (DOUBLE CIRCUIT)

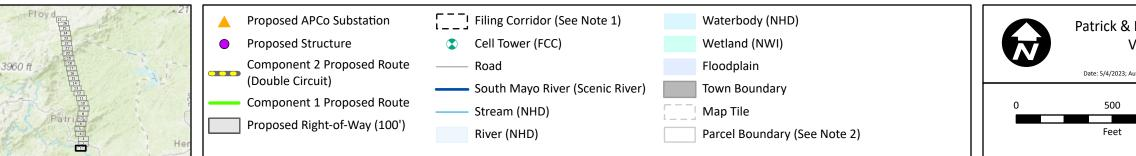
- 19 PROPOSED 138-KV SELF-SUPPORTING STEEL LATTICE TOWER (SINGLE CIRCUIT)
- 20 EXISTING STRUCTURE PHOTOGRAPHS
- 21 IMPROVEMENTS AT 138-KV HUFFMAN SUBSTATION
- 22 IMPROVEMENTS AT 138-KV WILLIS GAP SUBSTATION
- 23 PROPOSED 138-KV CLAUDVILLE SUBSTATION
- 24 PROPOSED 138-KV MAYO RIVER SUBSTATION
- 25 EXISTING 69-KV STUART SUBSTATION (TO BE RETIRED)
- 26 IMPROVEMENTS AT 138-KV WOOLWINE SUBSTATION
- 27 IMPROVEMENTS AT 138-KV FLOYD SUBSTATION
- 28 IMPROVEMENTS AT 138-KV PATRICK HENRY SUBSTATION
- 29 PROPOSED 138-KV SMITH RIVER SUBSTATION
- 30 PROPOSED 138-KV STONELEIGH SUBSTATION
- 31 IMPROVEMENTS AT 69/138-KV FIELDALE SUBSTATION
- 32 EXISTING 69-KV STANLEYTOWN SUBSTATION (TO BE RETIRED)
- 33 EXISTING 69-KV BASSETT SUBSTATION (TO BE RETIRED)
- 34 EXISTING 69/138-KV WEST BASSETT SUBSTATION (TO BE RETIRED)
- 35 EXISTING 138-KV PHILPOTT SWITCH (TO BE RETIRED)
- 36 EXISTING 138-KV FAIRYSTONE SUBSTATION (TRANSCLOSURE)
- 37 VISUAL SIMULATIONS
- 38 VDOT GENERAL HIGHWAY MAPS AND EXISTING TRANSMISSION FACILITIES

Exhibit 8: Component 2 GIS Constraints Map

Note 1: A typical 100 foot-wide ROW will be sited within an approximate 600-foot filing corridor. Based on its preliminary engineering analysis to date, the Company believes that the proposed ROW centerlines depicted on these maps are the most suitable alignments. However, the Company needs the flexibility to shift the centerlines no more than 250 feet in either direction from the proposed centerline as necessary after completion of ground surveys, geotechnical and environmental studies, additional interviews with landowners, and final engineering. Final line routes and structure locations will be determined during final engineering.







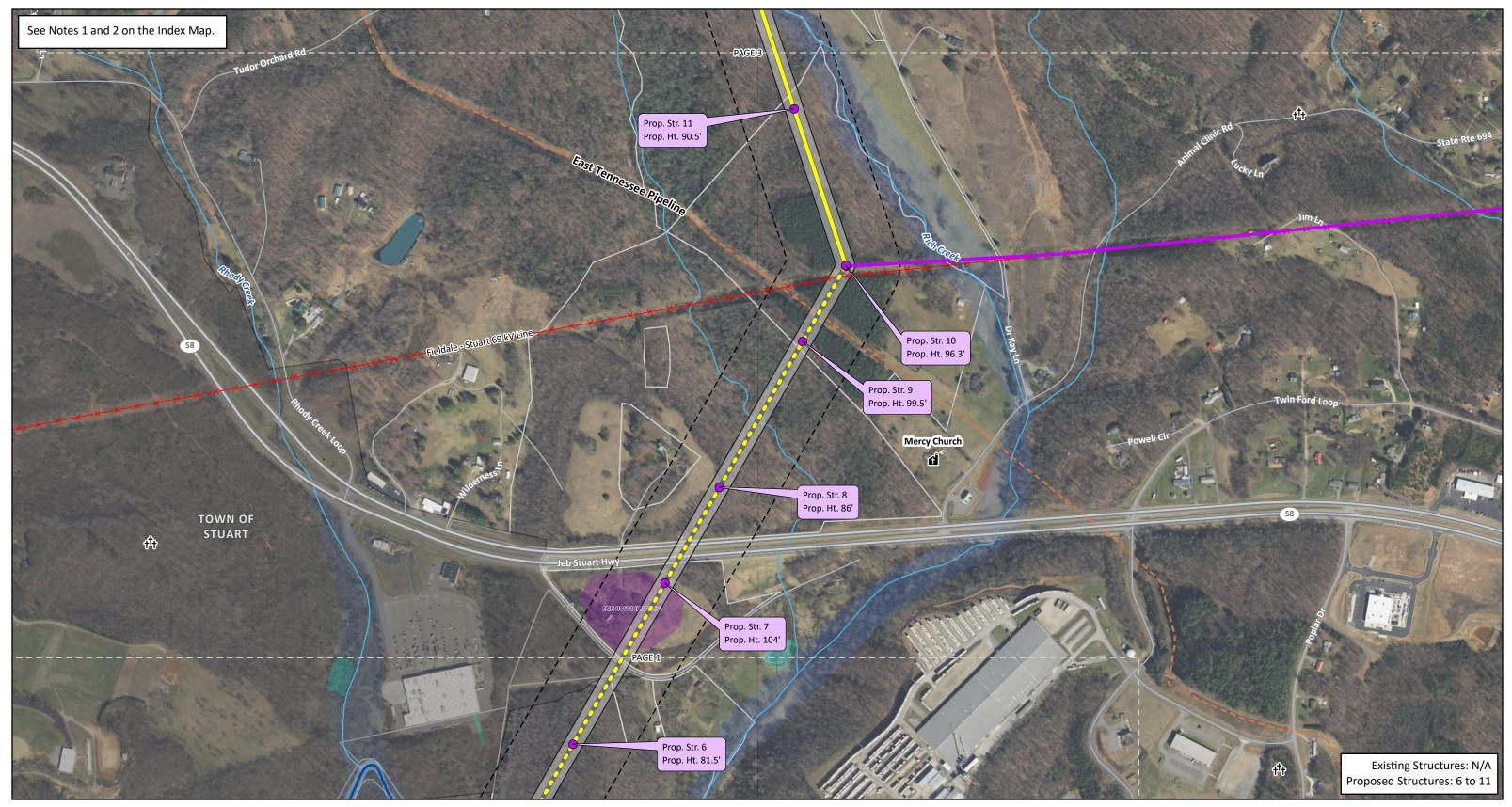
Date: 5/4/2023; Author: elundy; Project: 158529

1,000

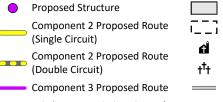
Map 1 of 27

Exhibit 8: Component 2 GIS Constraints Map









Existing Transmission Line to be Retired

Proposed Right-of-Way (100') Filing Corridor (See Note 1)

Place of Worship

††† Cemetery

—— Highway

Road

--- Natural Gas Pipeline

South Mayo River (Scenic River)

- Stream (NHD)

River (NHD)

Waterbody (NHD) Wetland (NWI)

Floodplain Architectural Resource (VDHR) Town Boundary Map Tile Parcel Boundary (See Note 2)

Patrick & Floyd Counties, Virginia Date: 5/4/2023; Author: elundy; Project: 158529

500 Feet

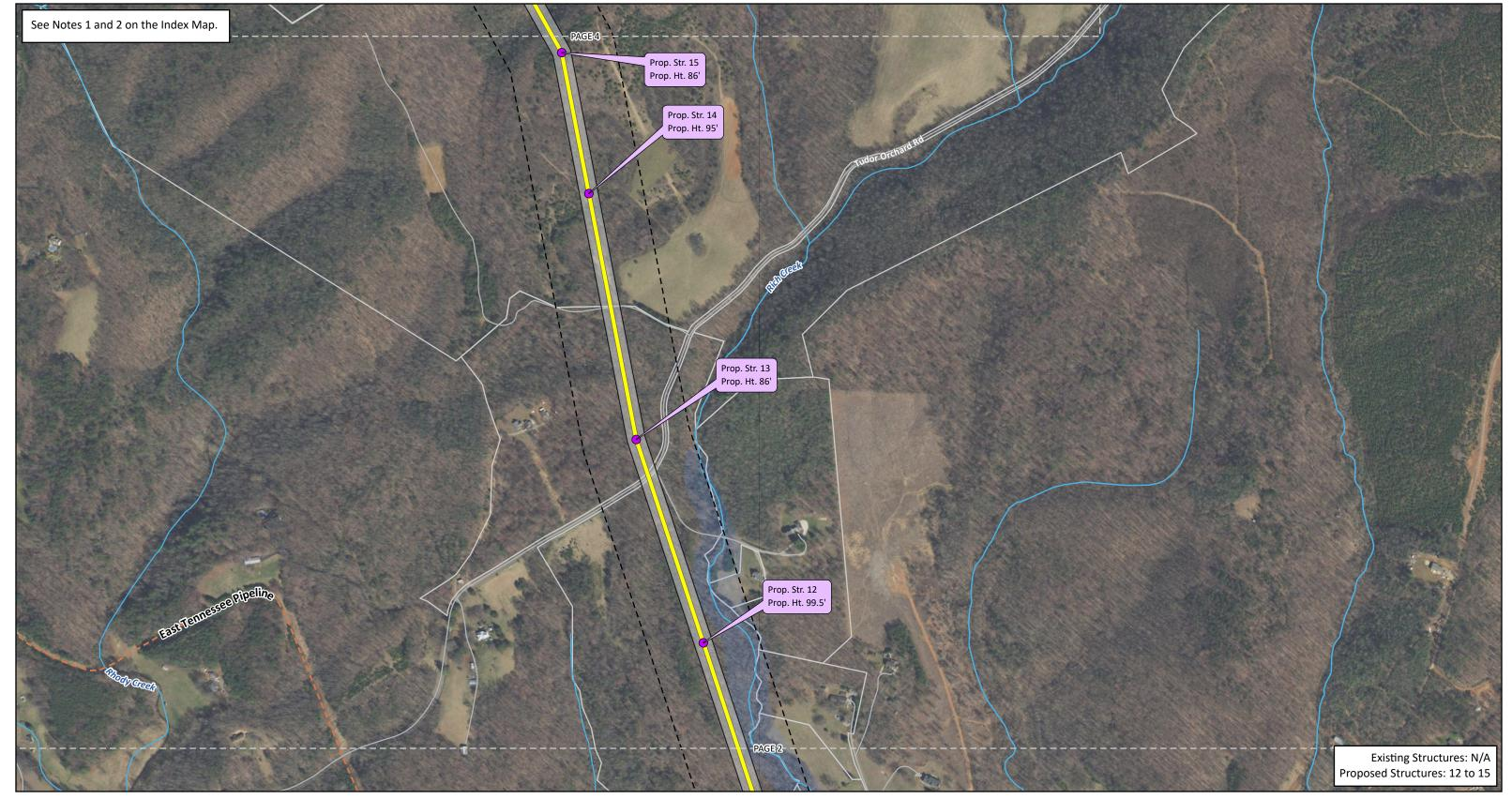
0

1,000

Map 2 of 27

Exhibit 8: Component 2 **GIS Constraints Map**








- Proposed Structure ightarrow
 - Component 2 Proposed Route (Single Circuit)
- Proposed Right-of-Way (100')
- Filing Corridor (See Note 1)

--- Natural Gas Pipeline

—— Stream (NHD)

----- Road

- Floodplain
- - Map Tile
 - Parcel Boundary (See Note 2)



Patrick & Floyd Counties, Virginia

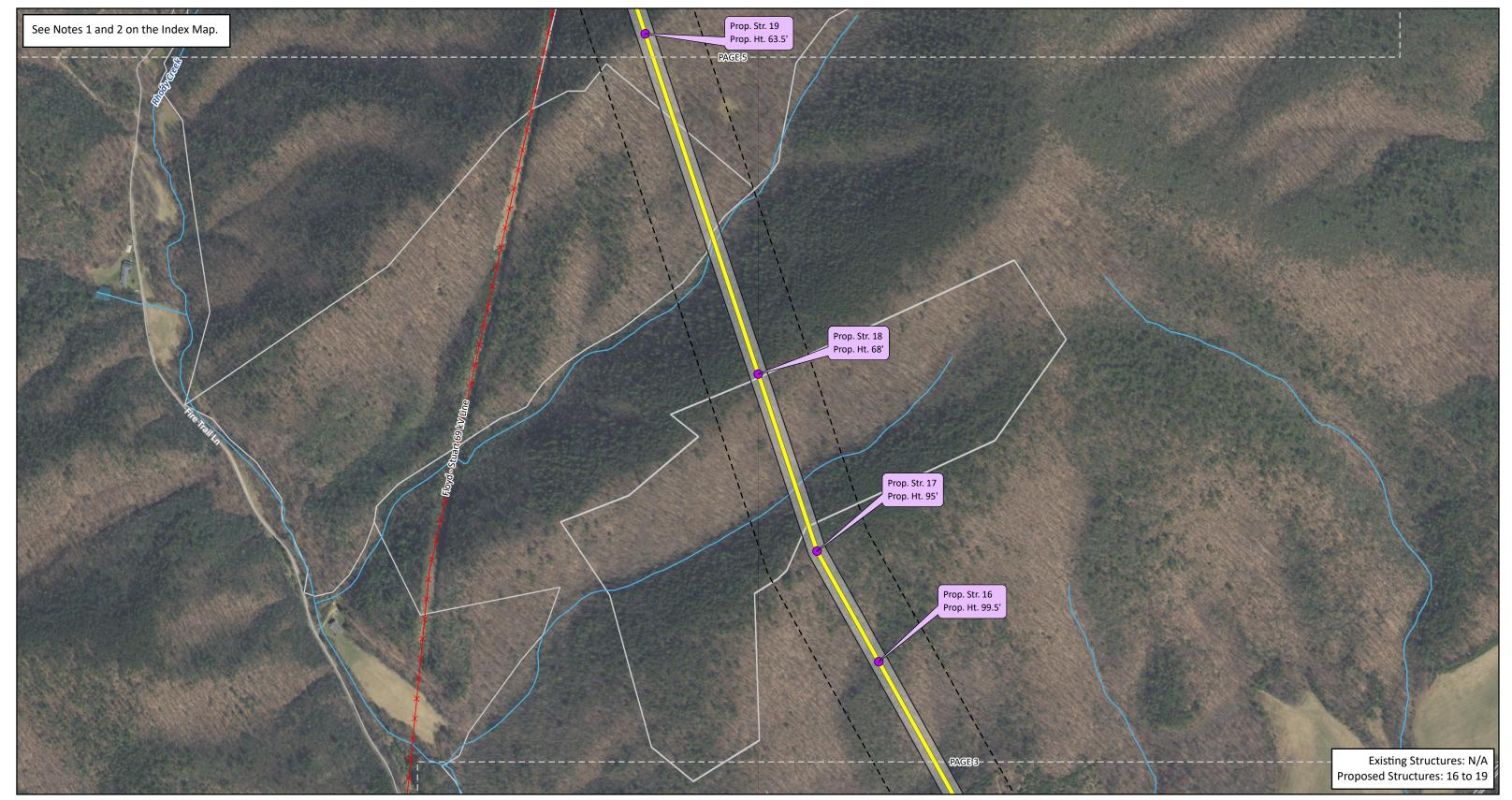
Date: 5/4/2023; Author: elundy; Project: 158529

1,000

Map 3 of 27

Exhibit 8: Component 2 **GIS Constraints Map**







21		•	Proposed Structure	Proposed Right-of-Way (100')	Waterbody (NHD)		Patrick &
			Component 2 Proposed Route	Filing Corridor (See Note 1)	Map Tile		,
-			(Single Circuit) Existing Transmission Line to be	Road	Parcel Boundary (See Note 2)		Date: 5/4/2023; /
000	×-	—×	Retired	——— Stream (NHD)		0	500
E							
1							Feet

Floyd Counties, Virginia

Author: elundy; Project: 158529

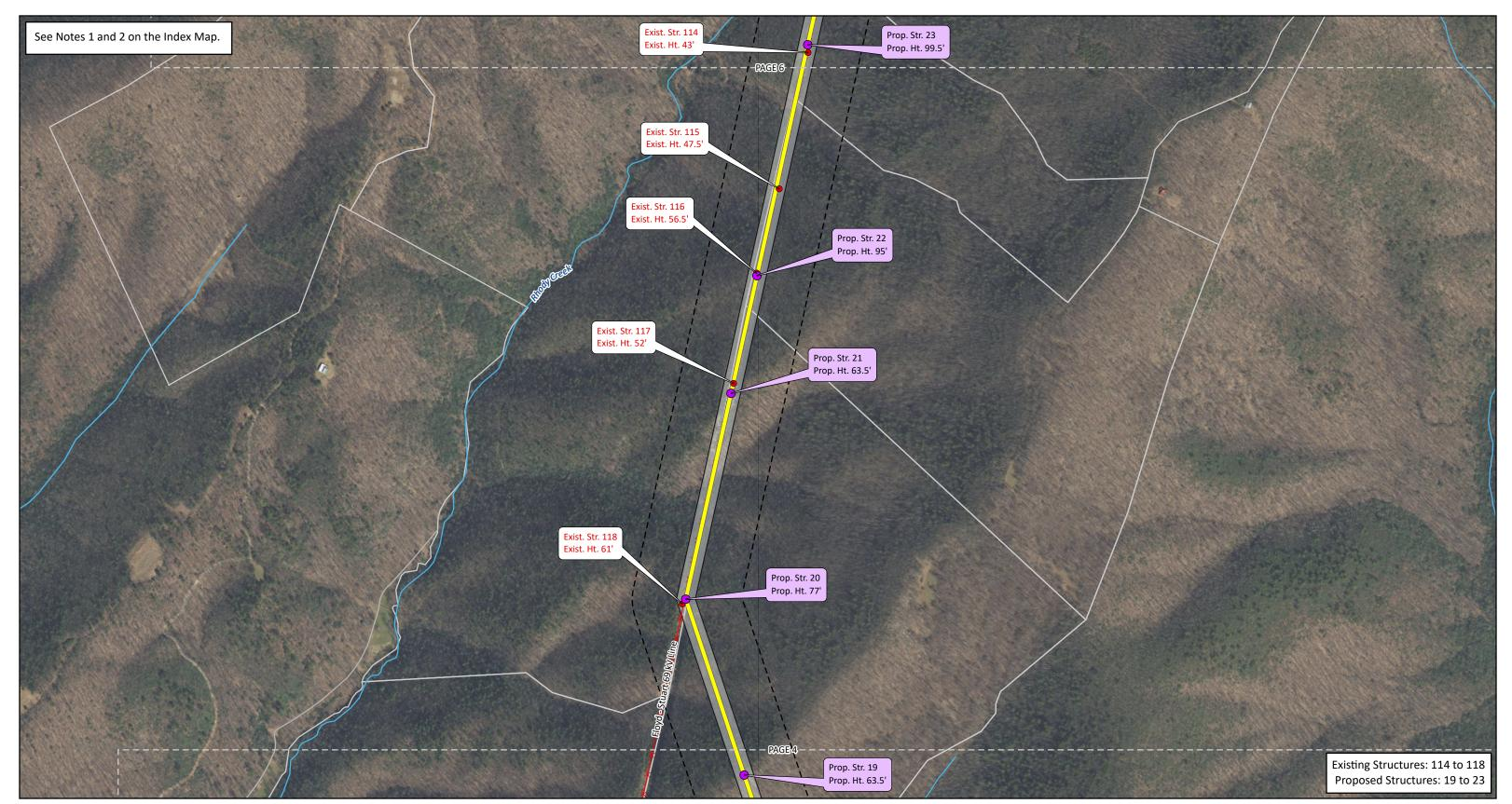
1,000

Map 4 of 27



An AEP Company

Exhibit 8:





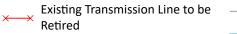
Proposed Structure

Removed

Existing APCo Structure to be

Component 2 Proposed Route (Single Circuit)

ightarrow




Proposed Right-of-Way (100')

Filing Corridor (See Note 1)

----- Road

- Stream (NHD)
- Map Tile

Parcel Boundary (See Note 2)



Patrick & Floyd Counties, Virginia

Date: 5/4/2023; Author: elundy; Project: 158529

1,000

Map 5 of 27




An AEP Company

Exhibit 8:







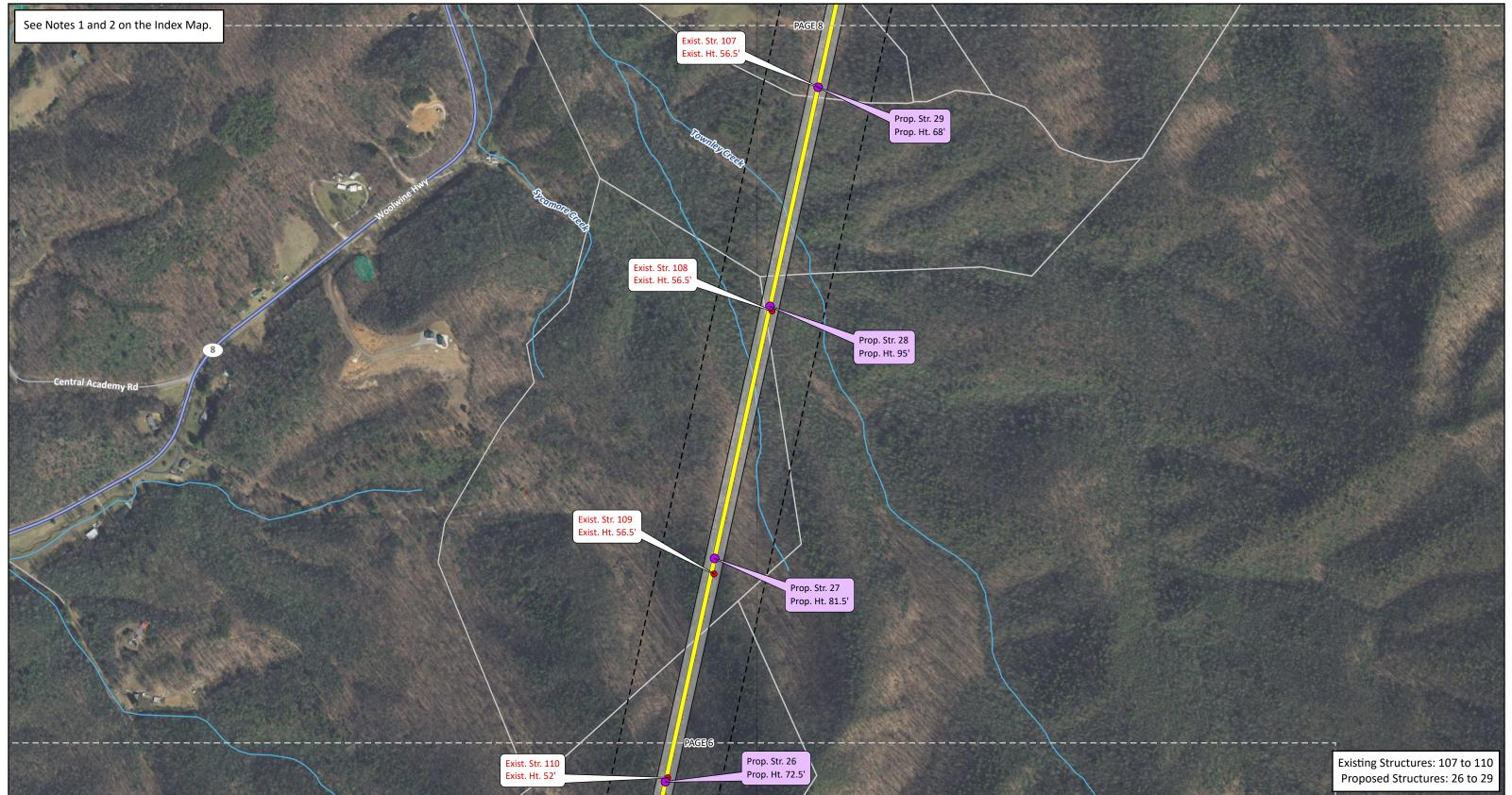
Date: 5/4/2023; Author: elundy; Project: 158529

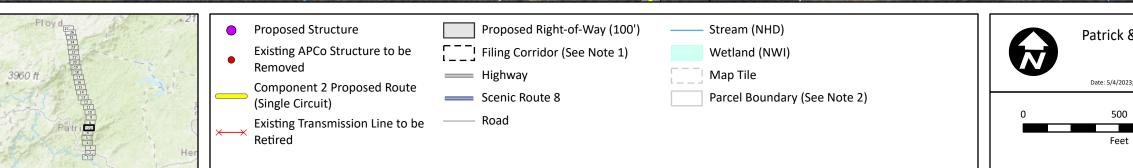
1,000

Map 6 of 27



Exhibit 8:





Date: 5/4/2023; Author: elundy; Project: 158529

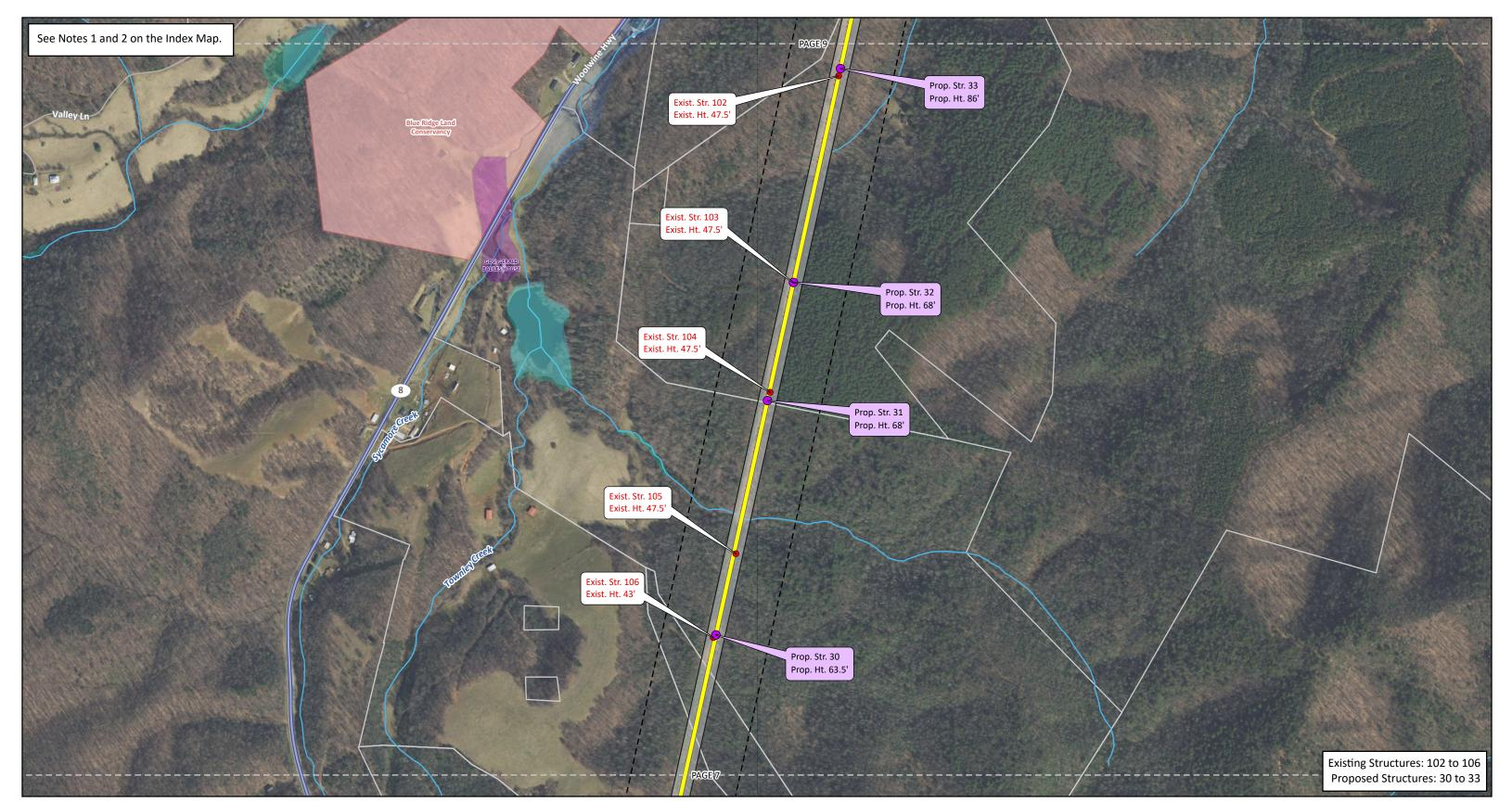
1,000

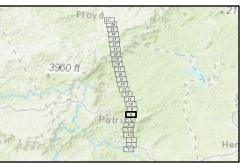
Map 7 of 27




An AEP Company

Exhibit 8:





- Proposed Structure
 Existing APCo Structure to be Removed
 Component 2 Proposed Pouto
 - Component 2 Proposed Route (Single Circuit) Existing Transmission Line to be
 - Retired
 - Proposed Right-of-Way (100')
- _____I Filing Corridor (See Note 1)
- —— Highway
- Scenic Route 8
- ----- Road
- to be _____ Stream (NHD)
 - Waterbody (NHD)
- Wetland (NWI)
 Floodplain
 Local Conservation Land
 Architectural Resource (VDHR)
 Map Tile
- Parcel Boundary (See Note 2)



Date: 5/4/2023; Author: elundy; Project: 158529

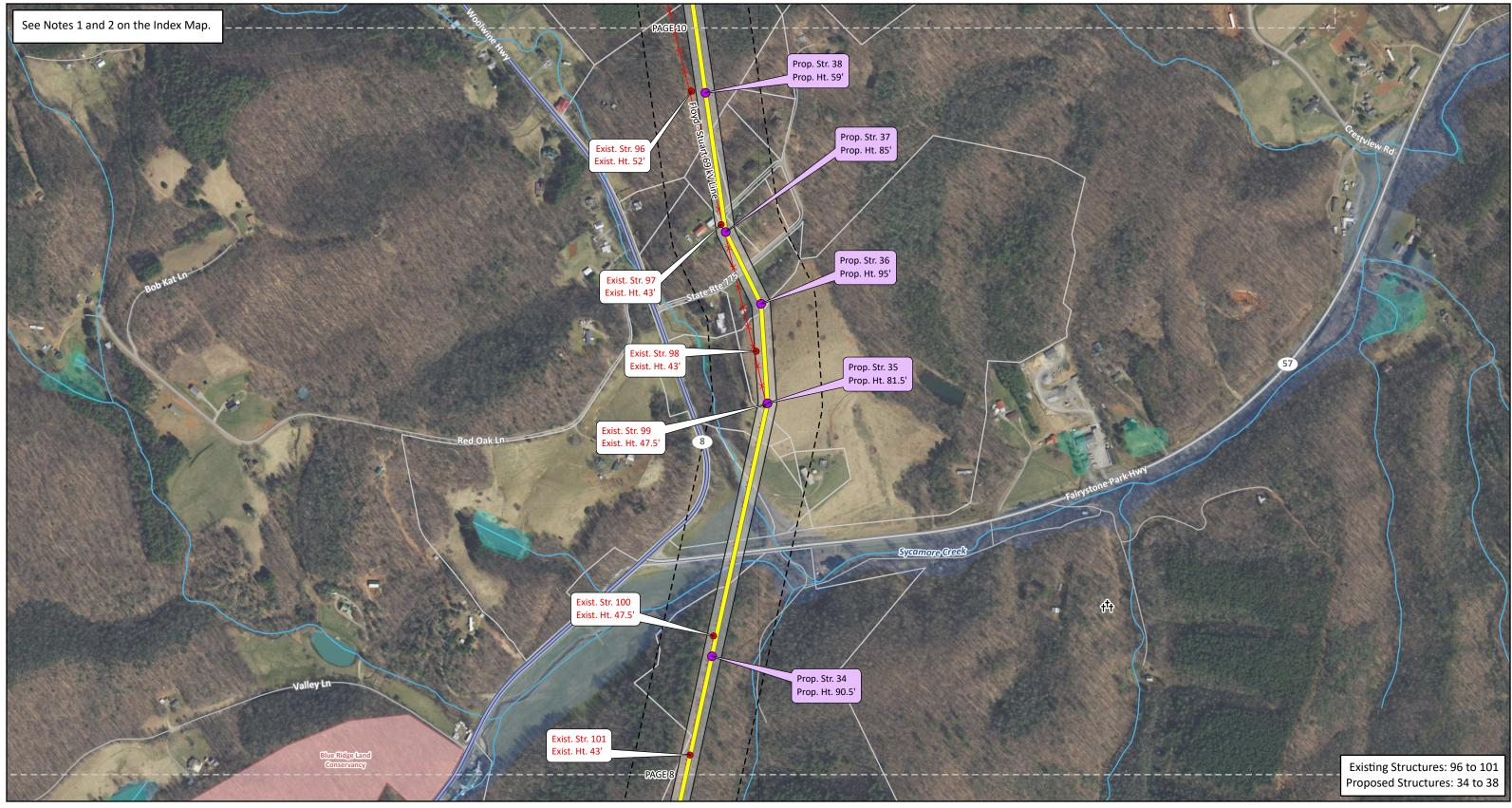
1,000

Map 8 of 27



An AEP Company

Exhibit 8:



-Floy d	Proposed Structure	<pre> Filing Corridor (See Note 1)</pre>	Wetland (NWI)			Patrick &
242 22 221	Existing APCo Structure to be	† [†] † Cemetery	Floodplain			V
3960 ft 17	Removed	—— Highway	Local Conservation Land			
16 15 14	Component 2 Proposed Route (Single Circuit)	Scenic Route 8	Architectural Resource (VDHR)	-		Date: 5/4/2023; Au
Patri	Existing Transmission Line to be	Road	Map Tile		0	500
S S S S S S S S S S S S S S S S S S S	Retired	——— Stream (NHD)	Parcel Boundary (See Note 2)			Feet
Her	Proposed Right-of-Way (100')	Waterbody (NHD)				Teet
				L		

Floyd Counties, Virginia

Author: elundy; Project: 158529

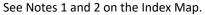
1,000

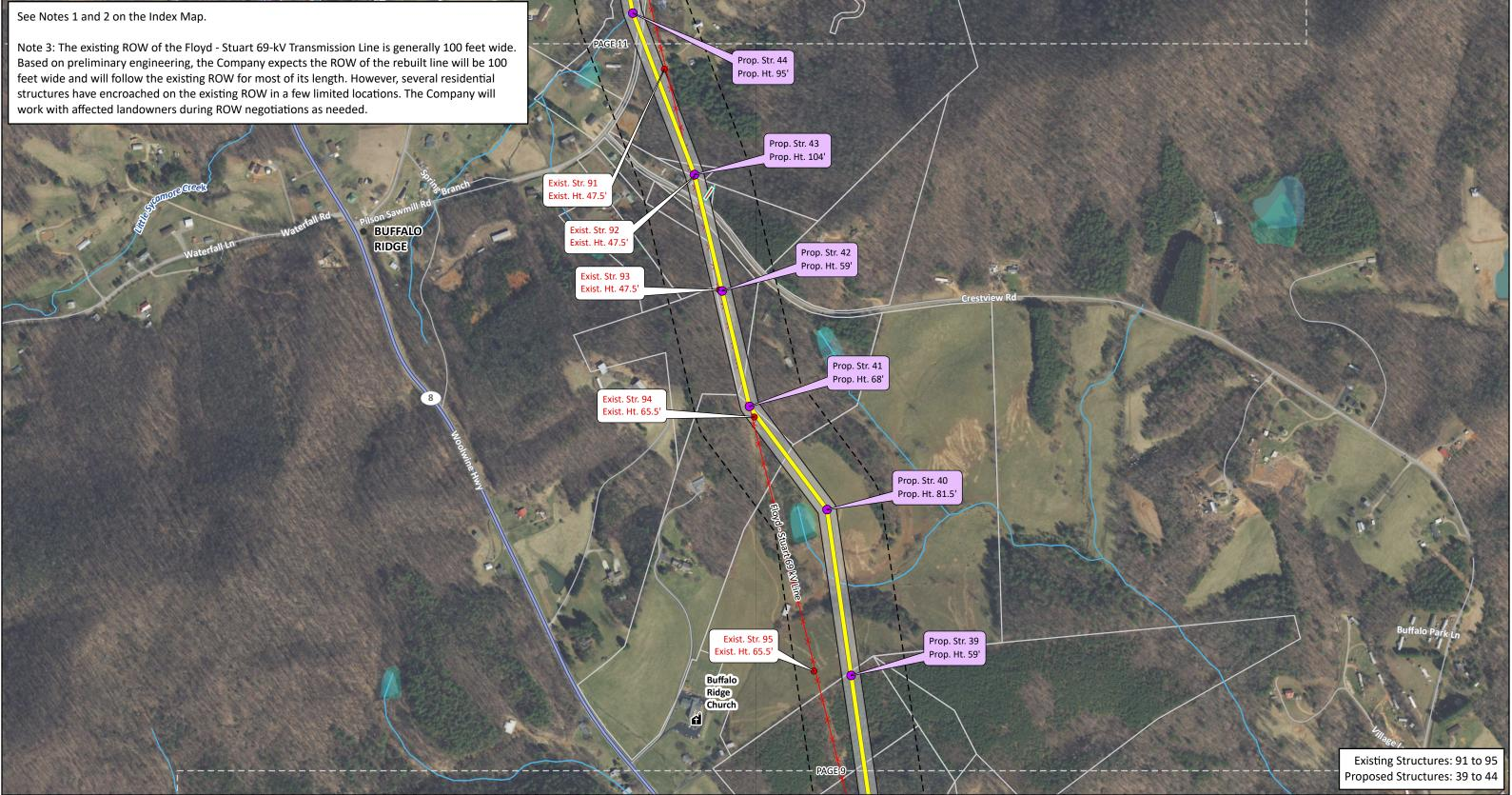
Map 9 of 27



An AEP Company

Exhibit 8:







- Proposed Structure \bigcirc Existing APCo Structure to be Removed
- Component 2 Proposed Route (Single Circuit) Existing Transmission Line to be
 - Retired
- Filing Corridor (See Note 1) Residential Structure (within proposed 100' ROW) (See Note 3) Place of Worship

Proposed Right-of-Way (100')

Populated Place •

fÎ

Highway Scenic Route 8 Road Stream (NHD) Waterbody (NHD)







Patrick & Floyd Counties, Virginia

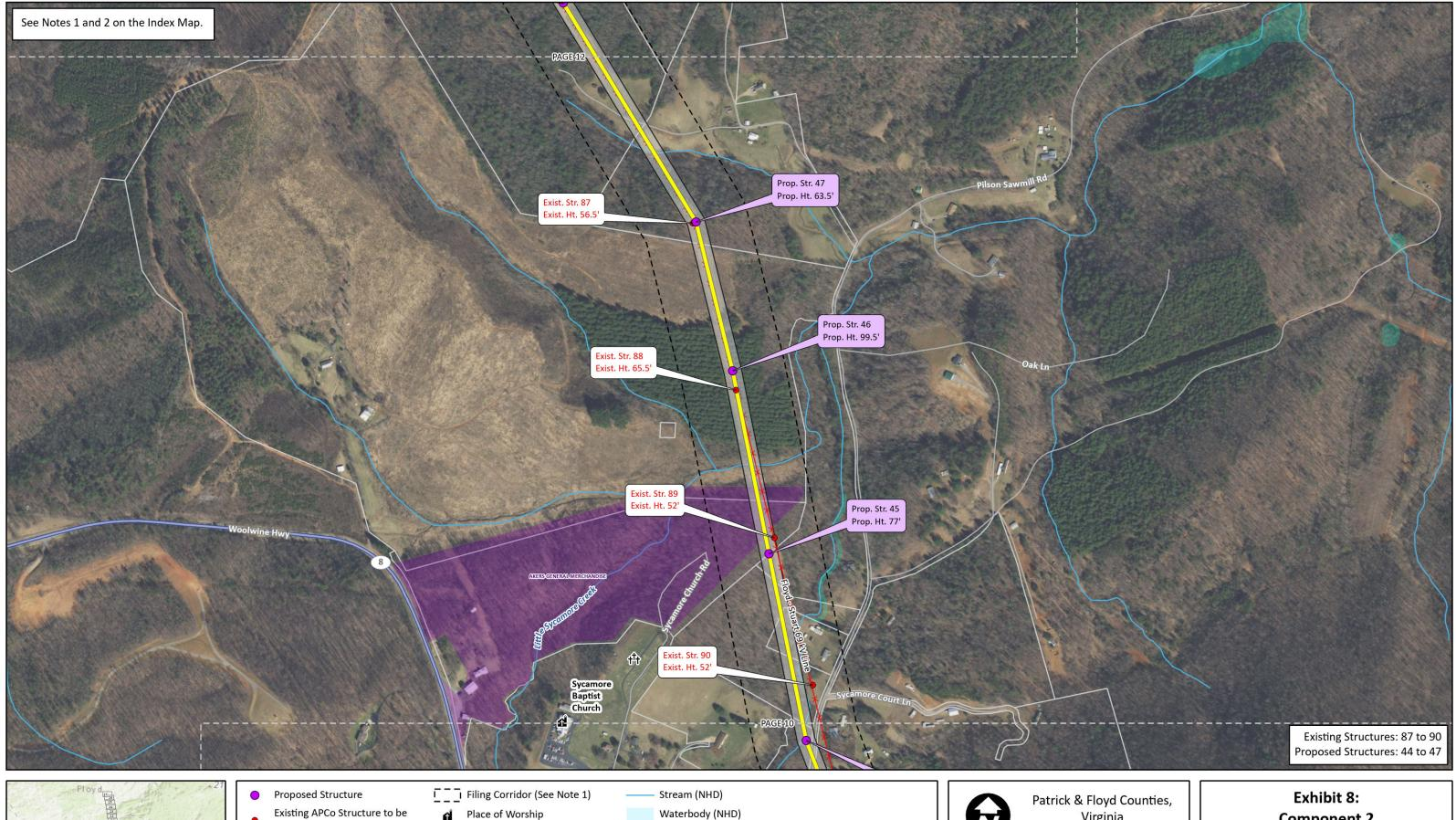
Date: 5/4/2023; Author: elundy; Project: 158529

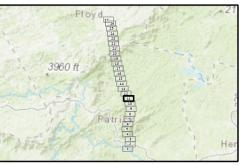
1,000

Map 10 of 27










- Existing APCo Structure to be Removed Component 2 Proposed Route
 - (Single Circuit) Existing Transmission Line to be
 - Retired
 - Proposed Right-of-Way (100')

- A Place of Worship
- t[†]† Cemetery
- =____ Highway
- Scenic Route 8
- ----- Road

- Architectural Resource (VDHR) Map Tile
 - Parcel Boundary (See Note 2)

Wetland (NWI)



Virginia

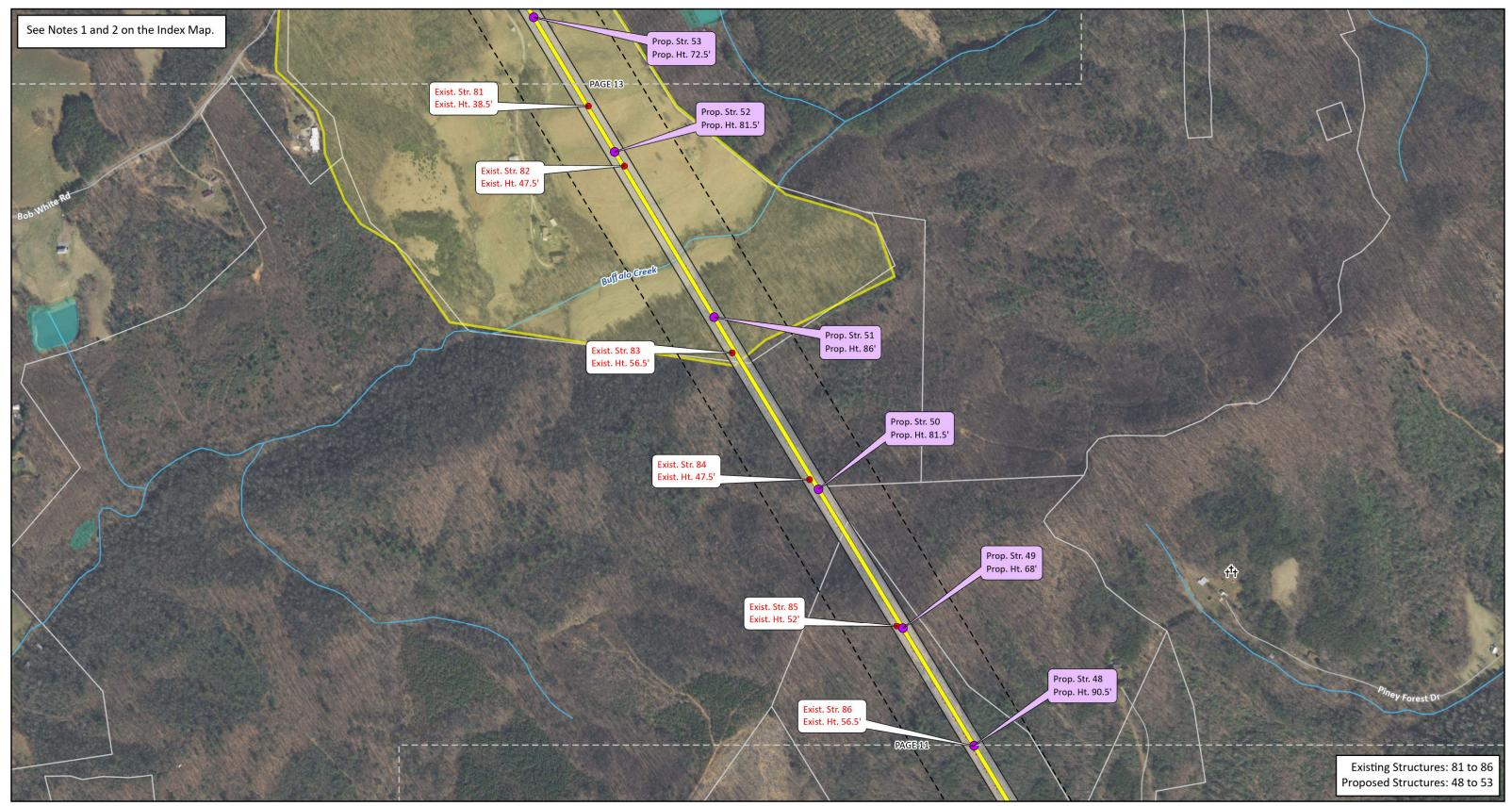
Date: 5/4/2023; Author: elundy; Project: 158529


1,000

Map 11 of 27



An AEP Company





3960 ft

Patrick & Floyd Counties, Virginia

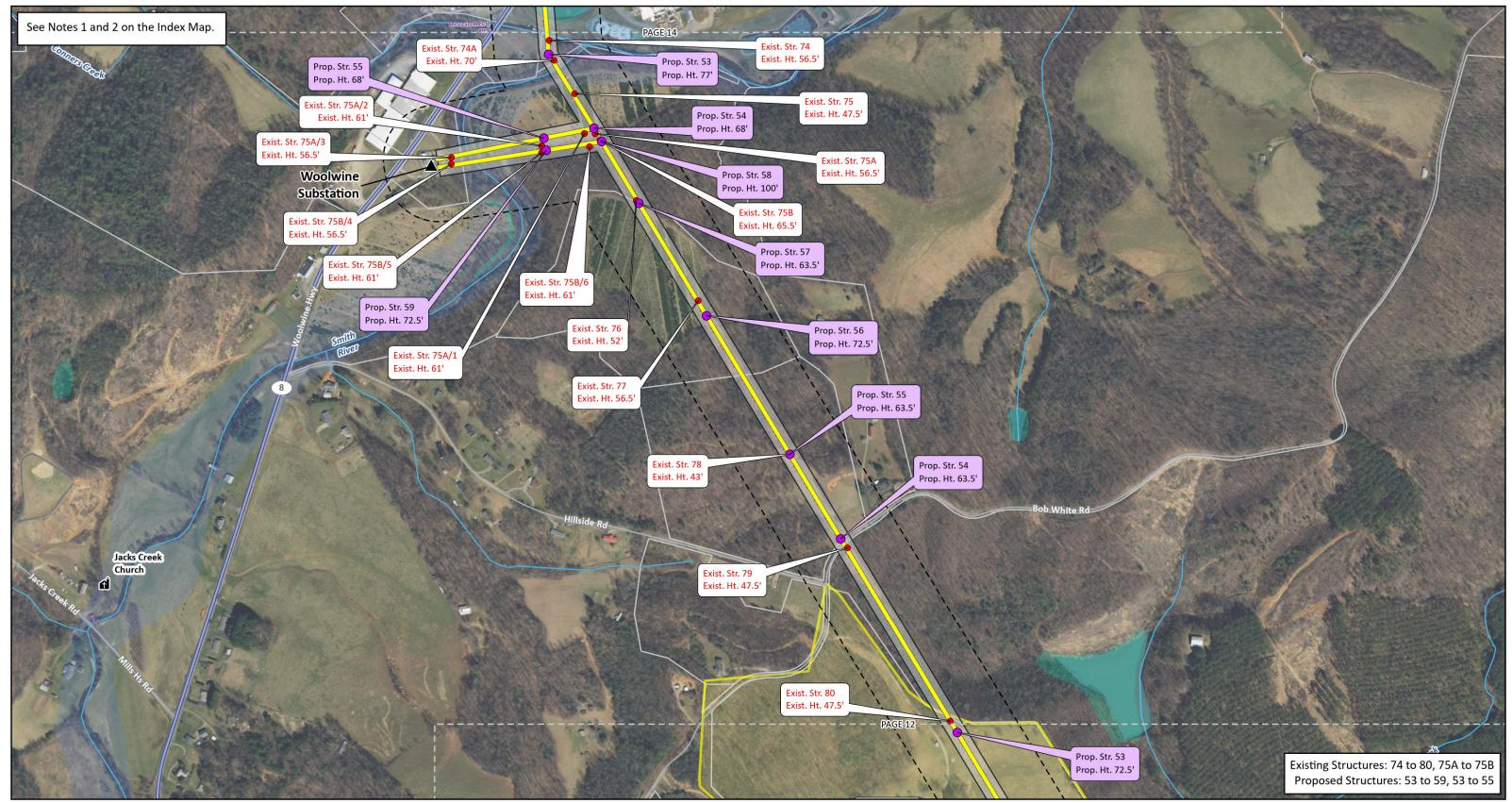
Date: 5/4/2023; Author: elundy; Project: 158529

1,000

Map 12 of 27

Exhibit 8: Component 2 **GIS Constraints Map**







Existing Transmission Line to be × Retired Proposed Right-of-Way (100') Existing APCo Structure to be Filing Corridor (See Note 1) Component 2 Proposed Route A Place of Worship =____ Highway

Existing APCo Substation

Proposed Structure


Removed

(Single Circuit)

0

Scenic Route 8 ----- Road Stream (NHD) Waterbody (NHD) Wetland (NWI)





Feet

Patrick & Floyd Counties, Virginia

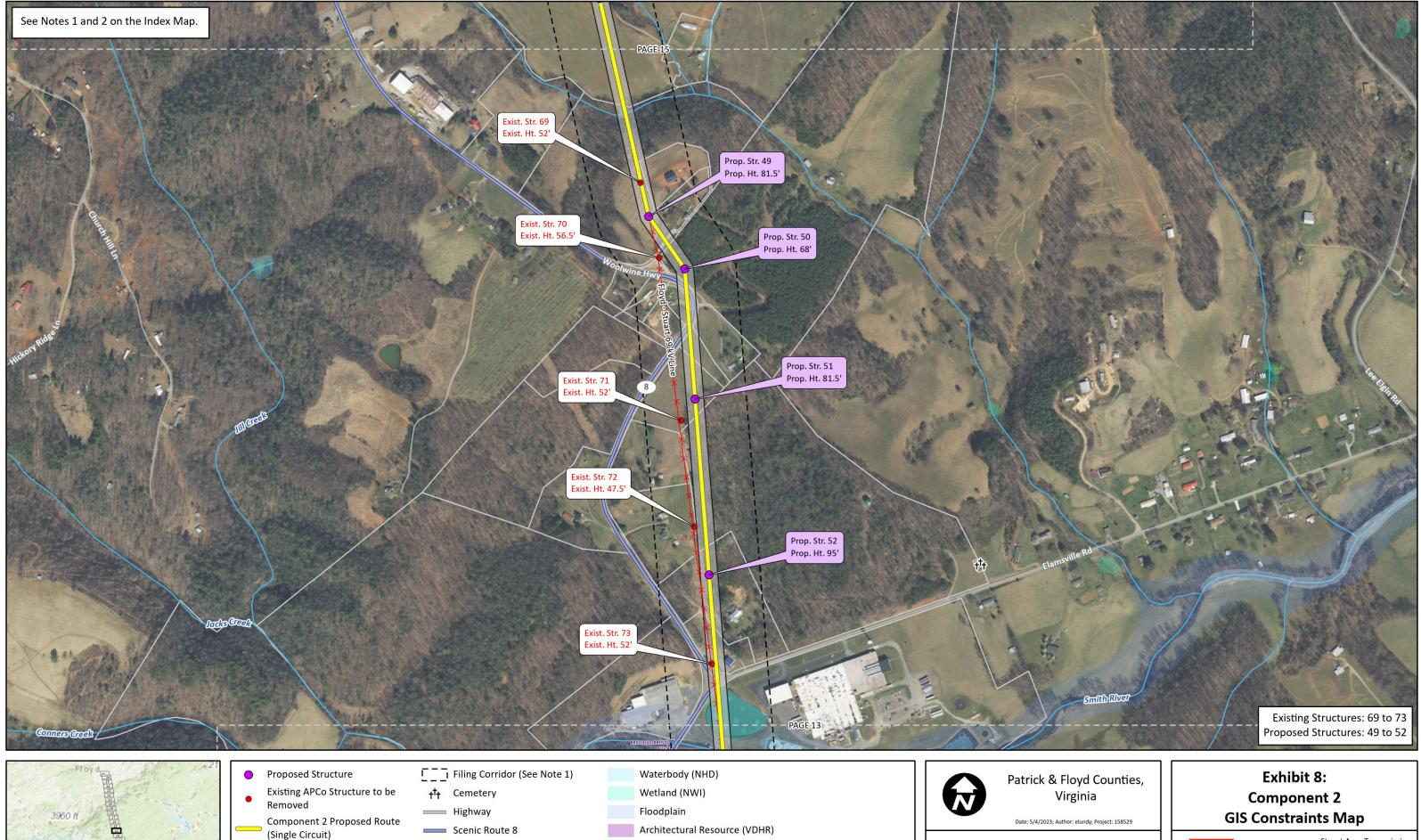
Date: 5/4/2023; Author: elundy; Project: 158529

1,000

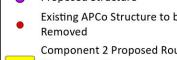
Map 13 of 27

Exhibit 8: **Component 2 GIS Constraints Map**









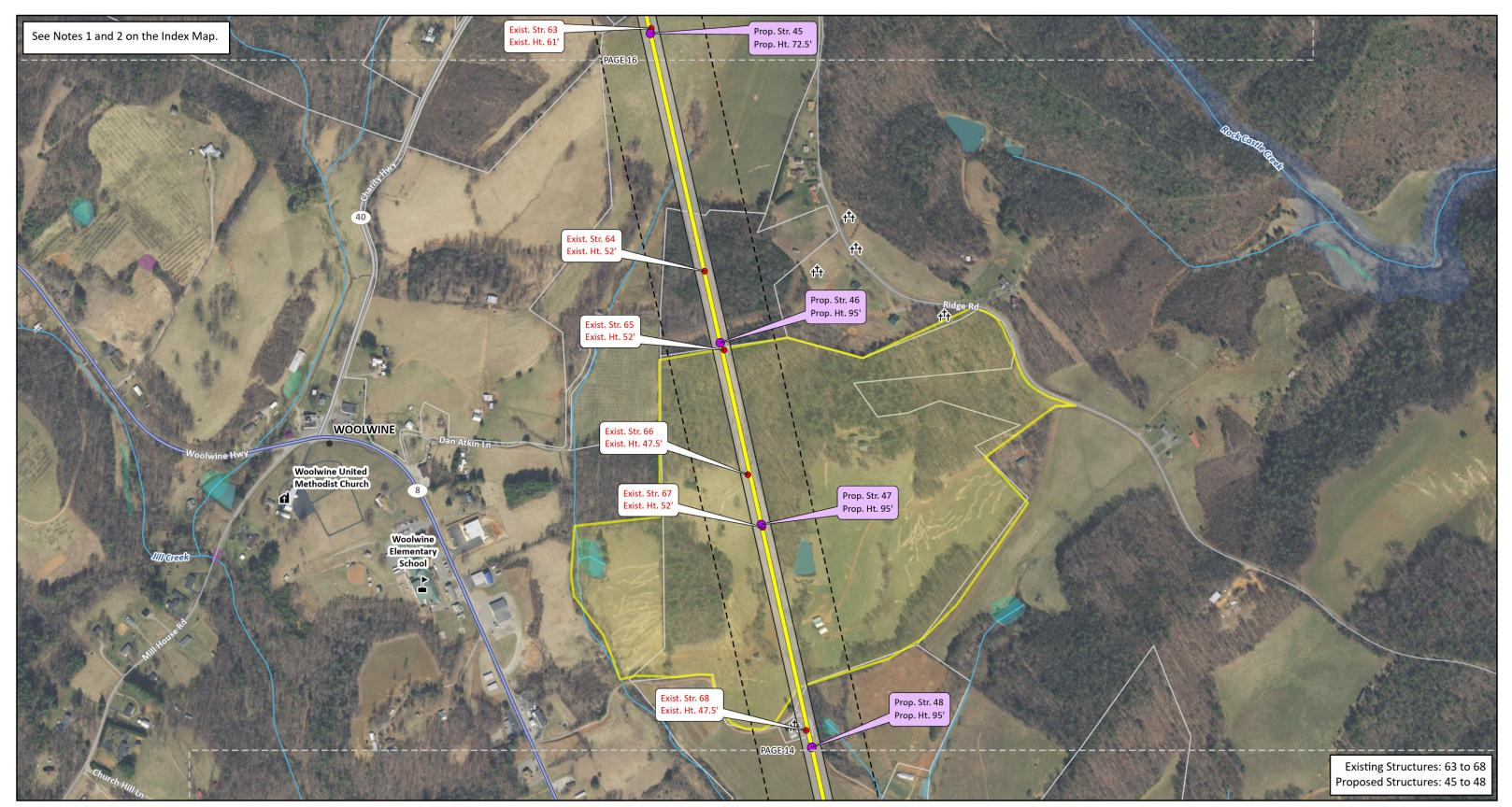
- (Single Circuit) Existing Transmission Line to be
- Retired Proposed Right-of-Way (100')

- Road
 - Stream (NHD)
 - River (NHD)

- Map Tile
 - Parcel Boundary (See Note 2)



An AEP Company





	Proposed Structure
•	Existing APCo Structure to be Removed
	Component 2 Proposed Route

 (Single Circuit)
 Existing Transmission Line to be Retired Place of WorshipSchool

Proposed Right-of-Way (100')

Filing Corridor (See Note 1)

tt Cemetery

ī.,

Populated Place
 Highway
 Scenic Route 8

------ Road ------ Stream (NHD)

Waterbody (NHD)

Wetland (NWI) Floodplain VOF Easement Architectural Resource (VDHR) Map Tile Parcel Boundary (See Note 2)



0 500

Patrick & Floyd Counties, Virginia

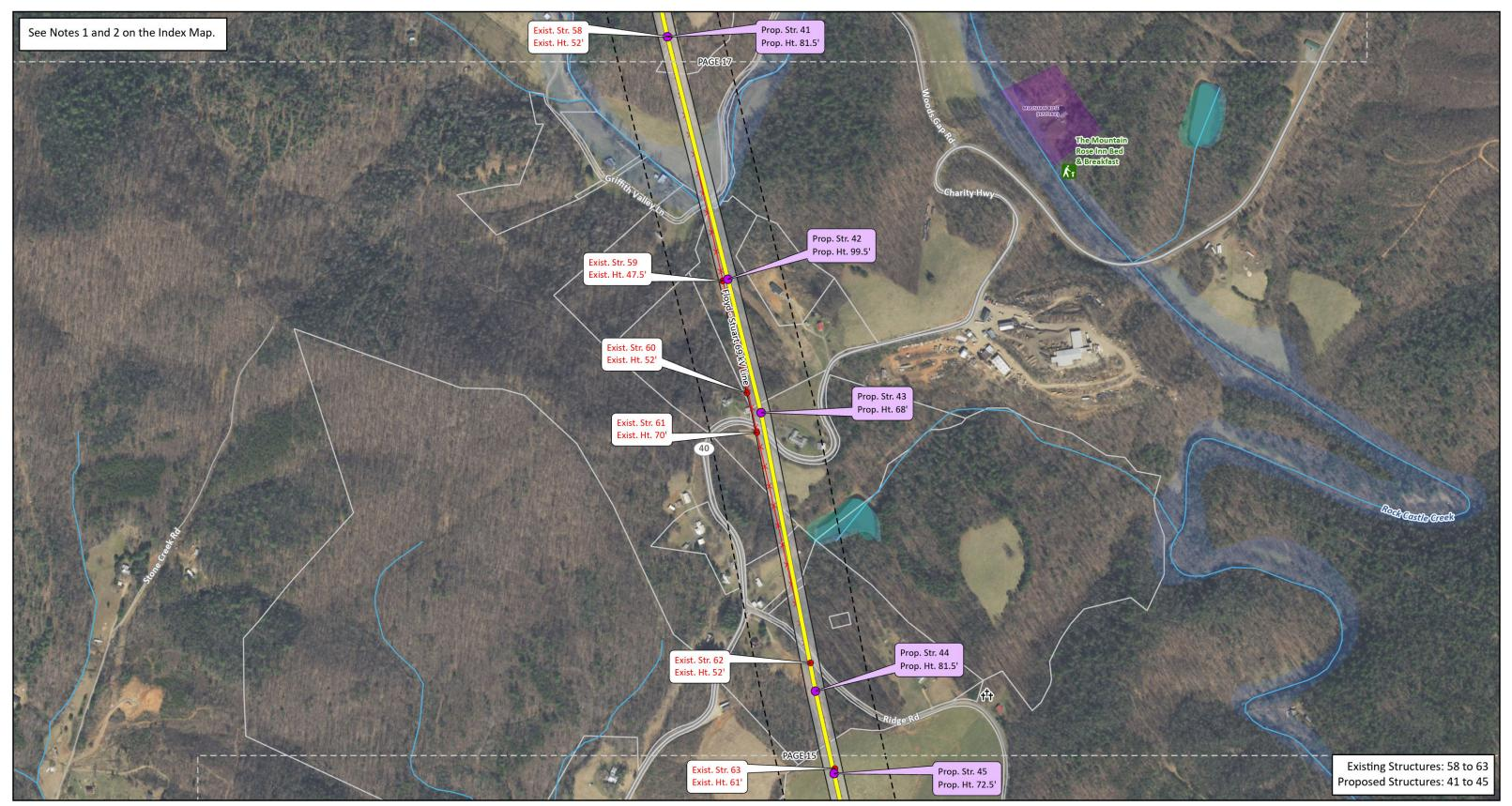
Date: 5/4/2023; Author: elundy; Project: 158529

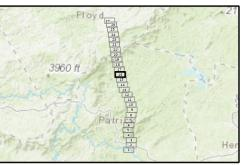
1,000

Map 15 of 27

Exhibit 8: Component 2 GIS Constraints Map








- Proposed Structure 0 Existing APCo Structure to be t[†]t Cemetery Removed Ŕτ Component 2 Proposed Route —— Highway (Single Circuit) ----- Road Existing Transmission Line to be
 - Retired
 - Proposed Right-of-Way (100')
- Filing Corridor (See Note 1)
- Birding and Wildlife Trail Sites
- —— Stream (NHD)

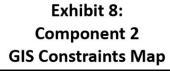
- Waterbody (NHD) Wetland (NWI) Floodplain Architectural Resource (VDHR) Map Tile
- Parcel Boundary (See Note 2)



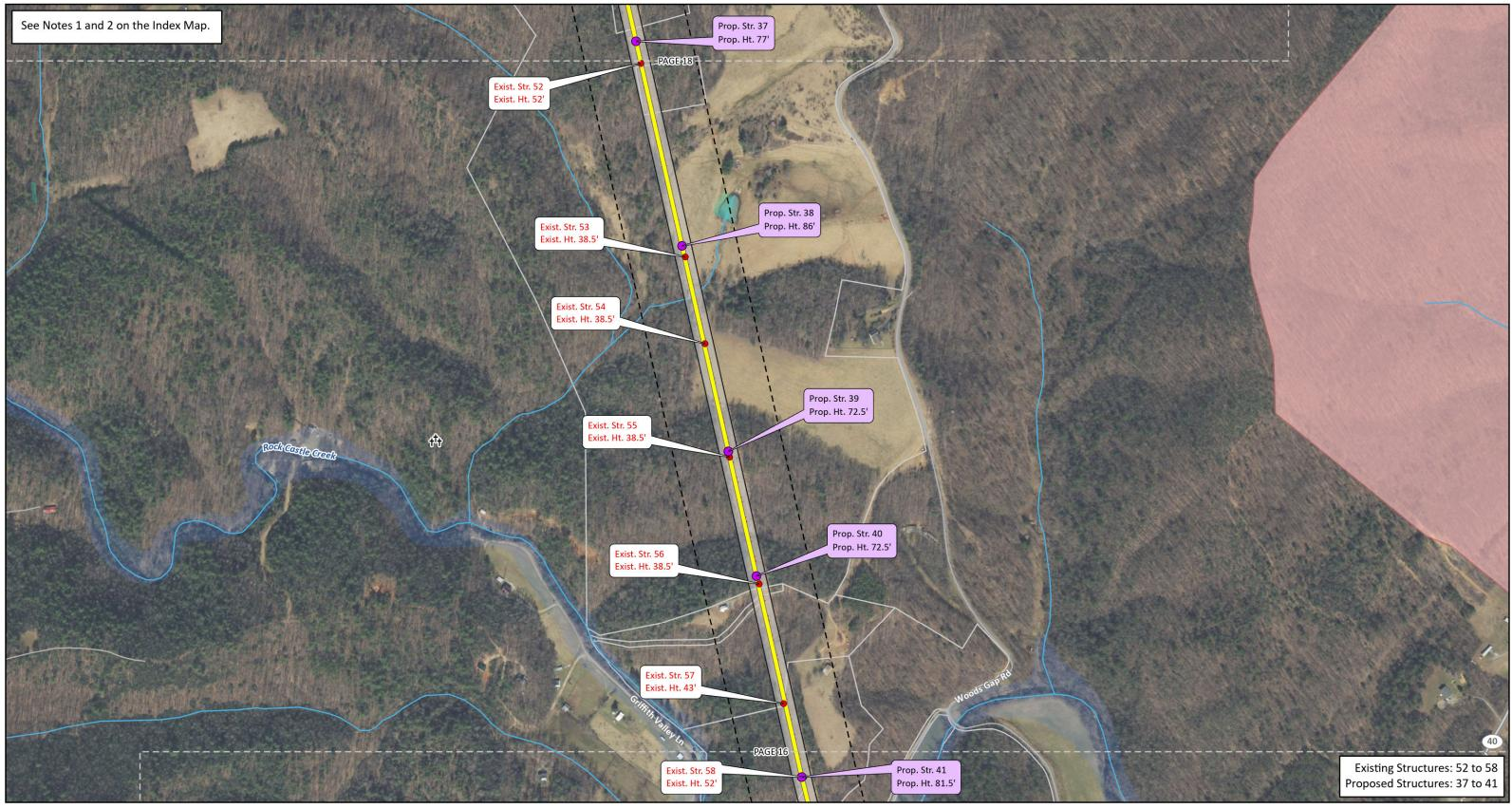
Date: 5/4/2023; Author: elundy; Project: 158529

1,000

Map 16 of 27



APPALACHIAN POWER An AEP Company



Ploy d	•	Proposed Structure	Proposed Right-of-Way (100')	Waterbody (NHD)		$\mathbf{\wedge}$	Patrick & F
24 23 22 22 23 20		Existing APCo Structure to be	[] Filing Corridor (See Note 1)	Wetland (NWI)	- 8		Vi
		Removed	† [†] † Cemetery	Floodplain		V	Date: 5/4/2023; Auth
111		Component 2 Proposed Route (Single Circuit)	——— Highway	Local Conservation Land			
Patri		Existing Transmission Line to be	Road	Map Tile		0	500
	××	Retired	——— Stream (NHD)	Parcel Boundary (See Note 2)			Feet
Her Her					11		

3960

Floyd Counties, Virginia

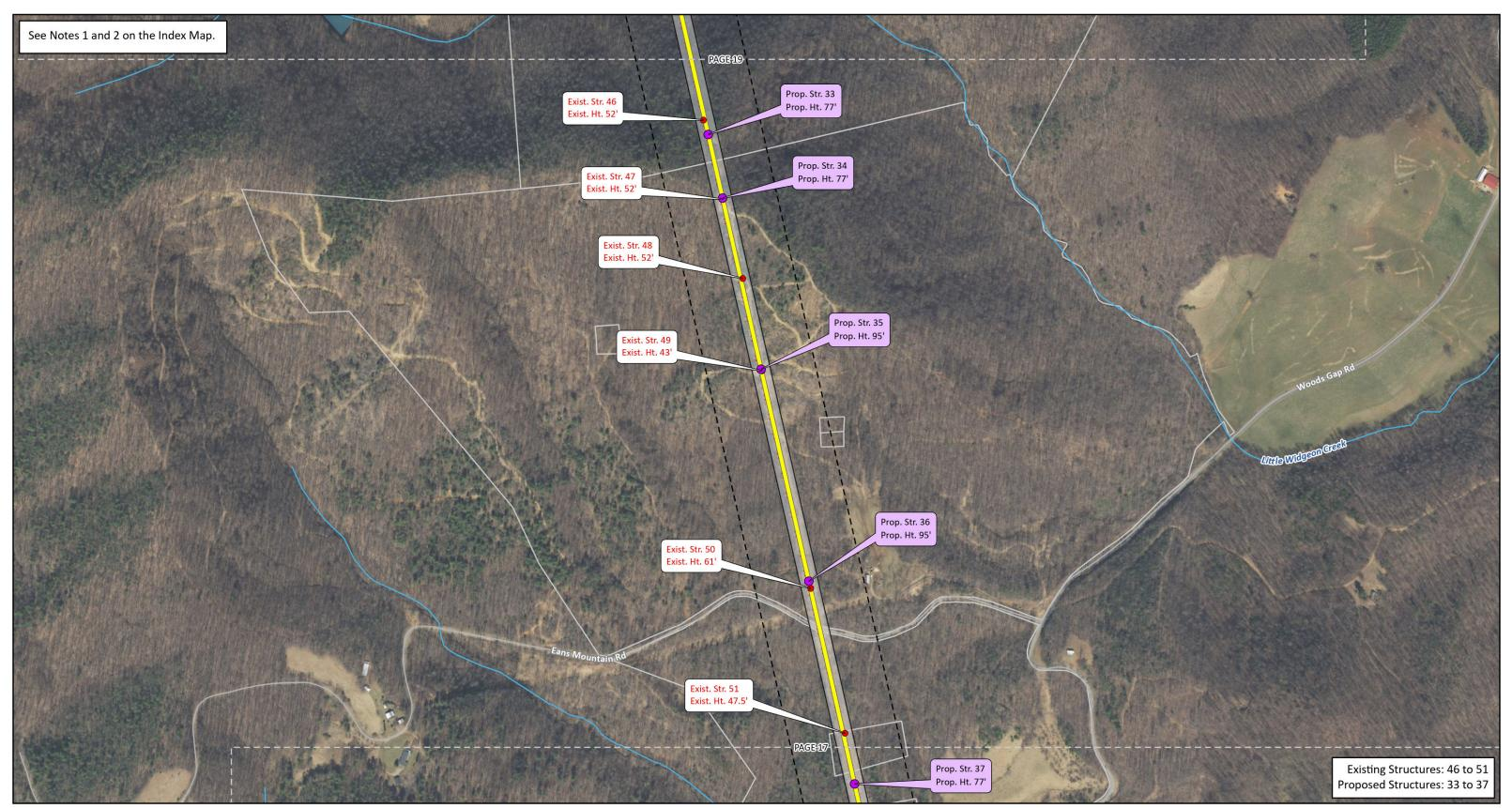
Author: elundy; Project: 158529

1,000

Map 17 of 27










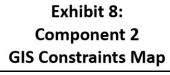




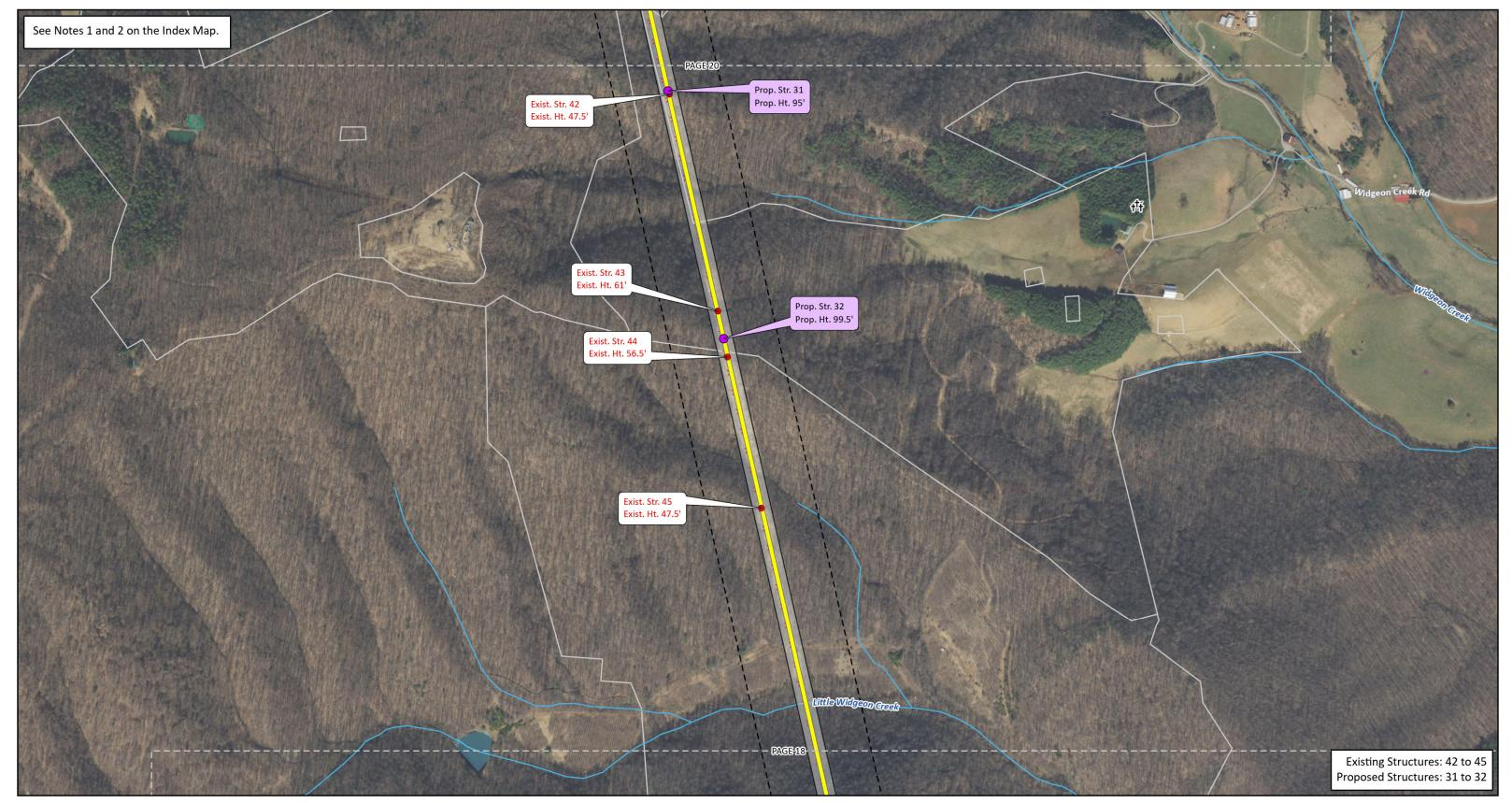
Date: 5/4/2023; Author: elundy; Project: 158529

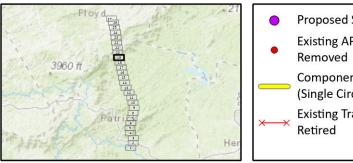
1,000

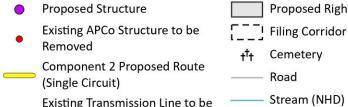
Map 18 of 27



APPALACHIAN POWER An AEP Company








- Existing Transmission Line to be
- Proposed Right-of-Way (100') Filing Corridor (See Note 1)

Waterbody (NHD)

- Wetland (NWI)
- Architectural Resource (VDHR)
- Map Tile
- Parcel Boundary (See Note 2)



Patrick & Floyd Counties, Virginia

Date: 5/4/2023; Author: elundy; Project: 158529

1,000

Map 19 of 27

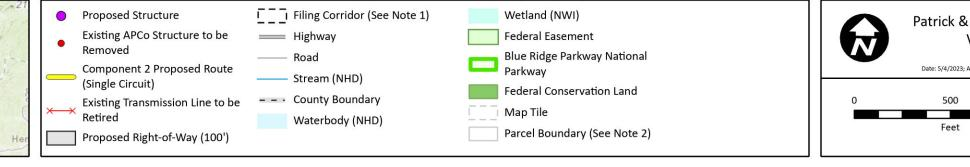


Exhibit 8:

Component 2







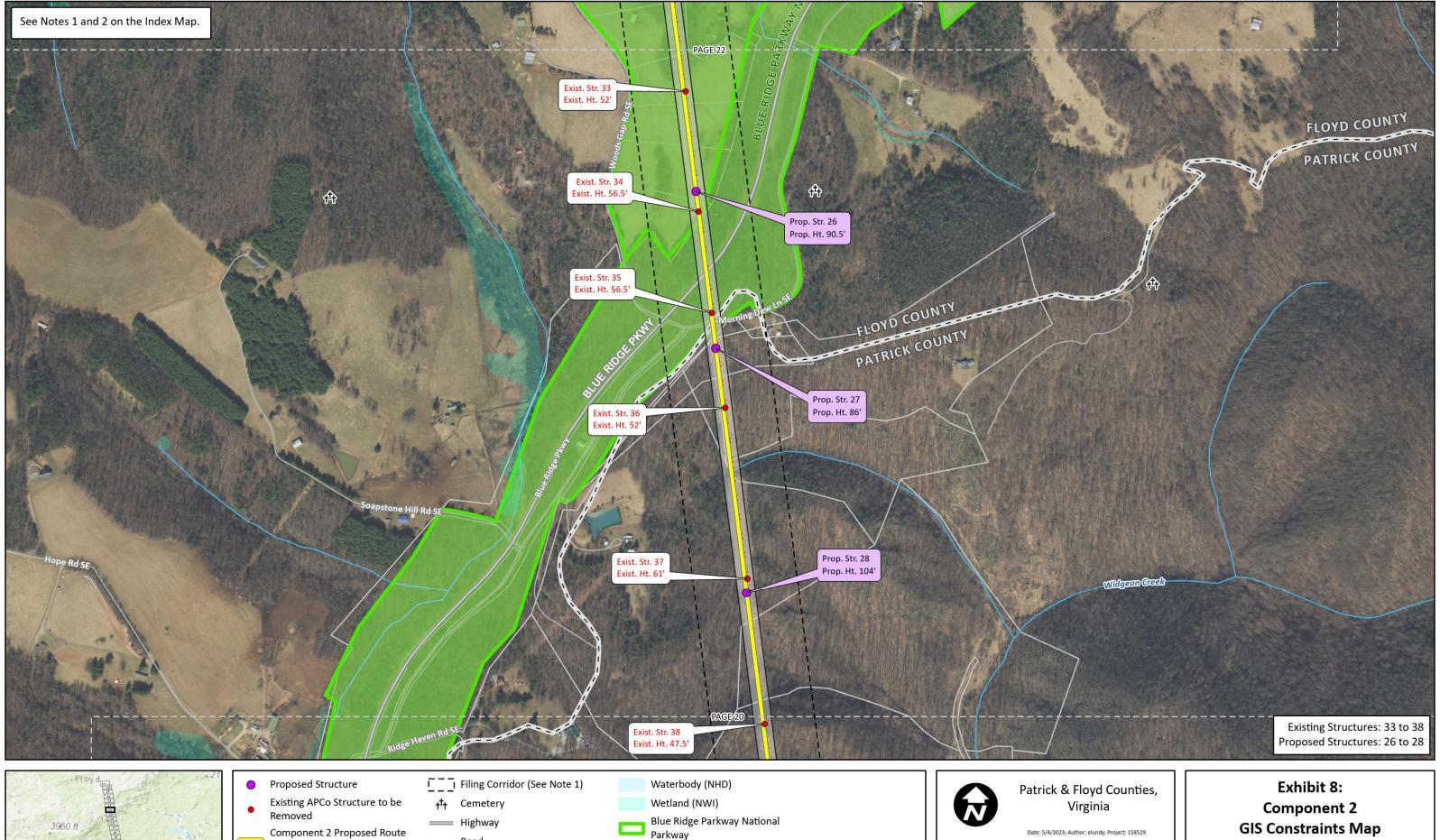
Date: 5/4/2023; Author: elundy; Project: 158529

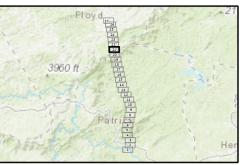
1,000

Map 20 of 27

Exhibit 8: Component 2 GIS Constraints Map








0	Proposed Structure


- Component 2 Proposed Route (Single Circuit)
- Existing Transmission Line to be Retired
- Proposed Right-of-Way (100')

- Road
- Stream (NHD)
 - - · County Boundary





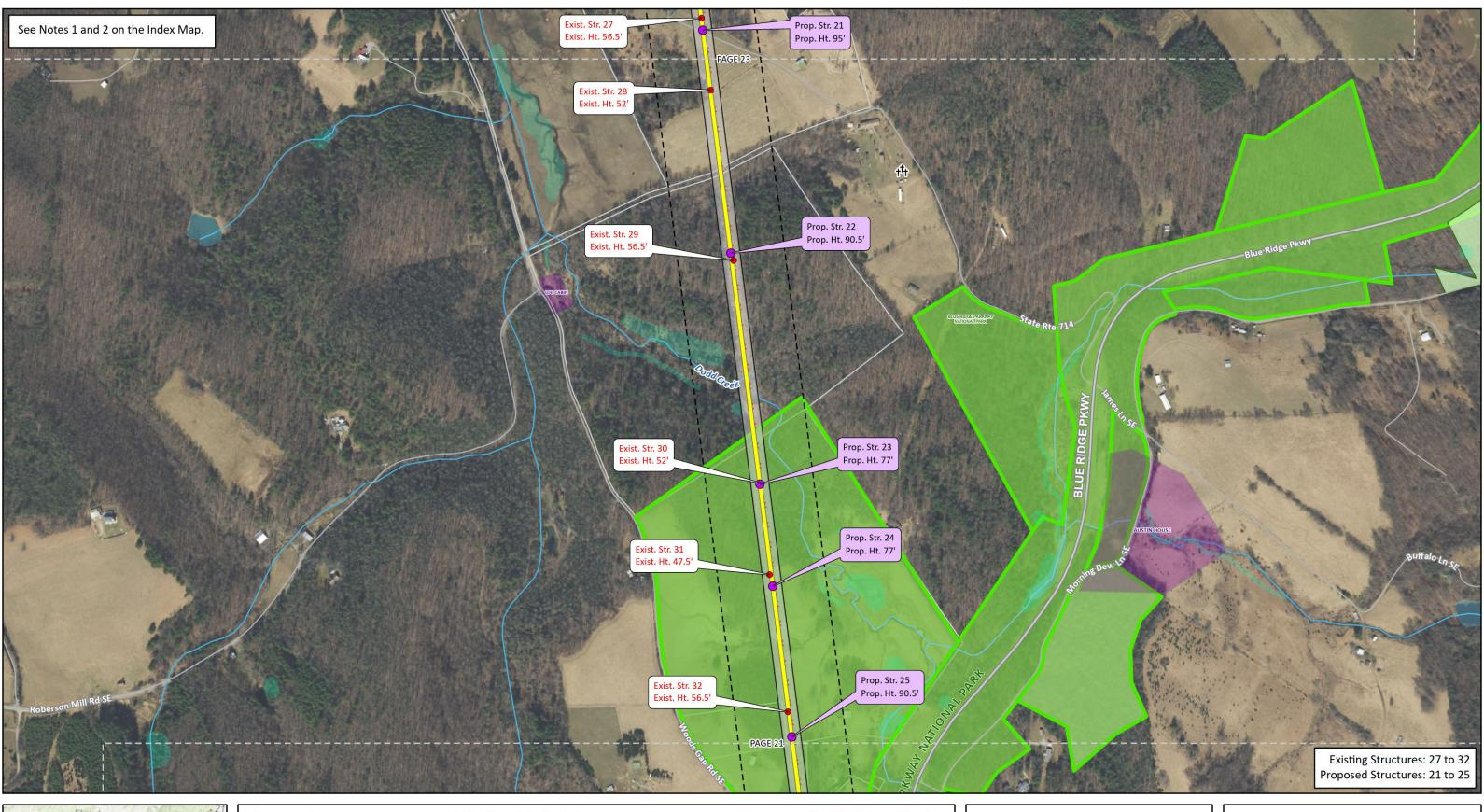






1,000

Map 21 of 27








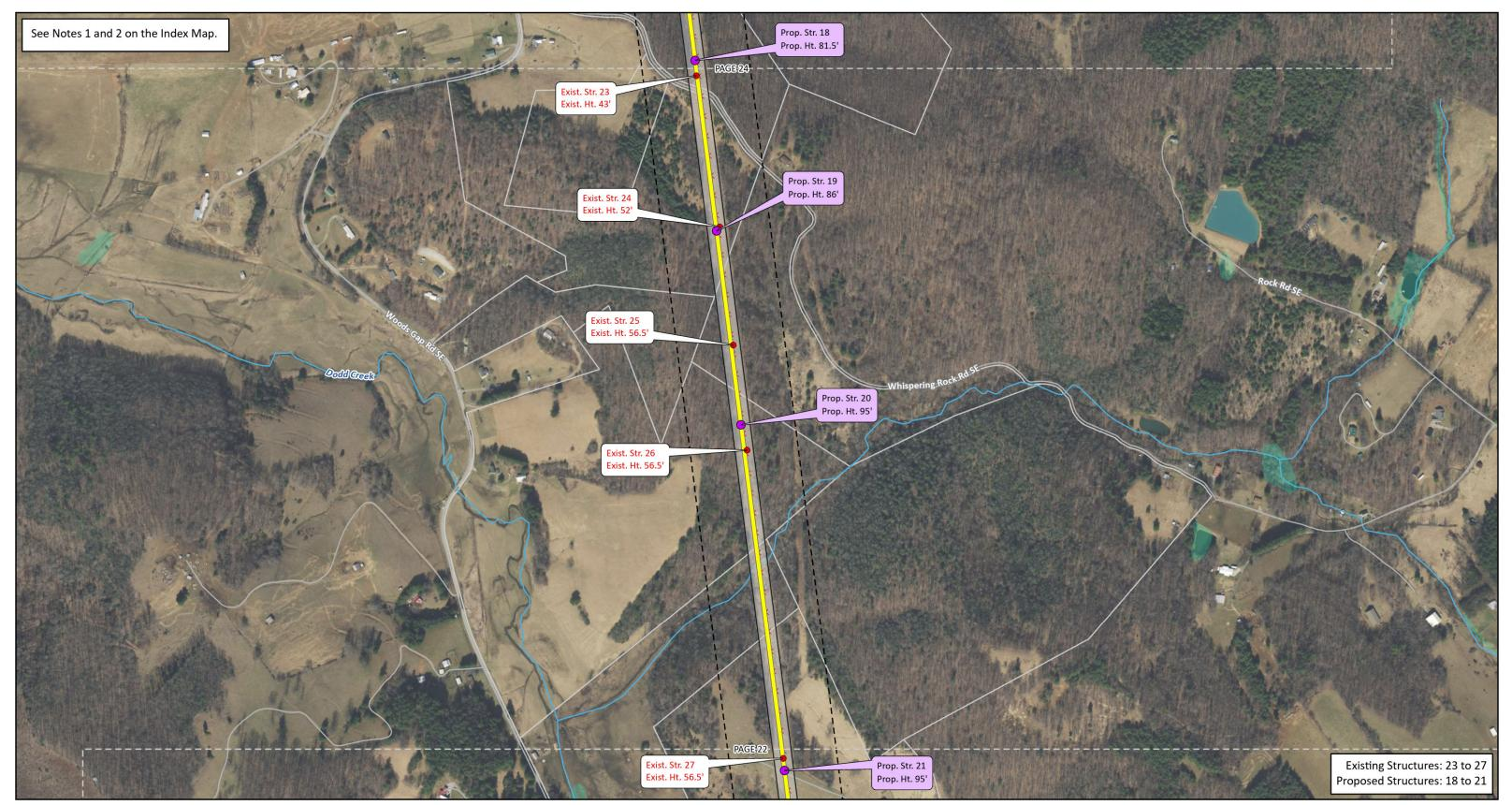
Date: 5/4/2023; Author: elundy; Project: 158529

1,000

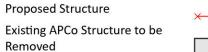
Map 22 of 27



APPALACHIAN POWER An AEP Company







Component 2 Proposed Route

(Single Circuit)

 \bigcirc

.

be Existing Transmission Line to be Retired

Proposed Right-of-Way (100')


—— Road

- Stream (NHD)
- Waterbody (NHD)

Wetland (NWI)

Map Tile

Parcel Boundary (See Note 2)



Patrick & Floyd Counties, Virginia

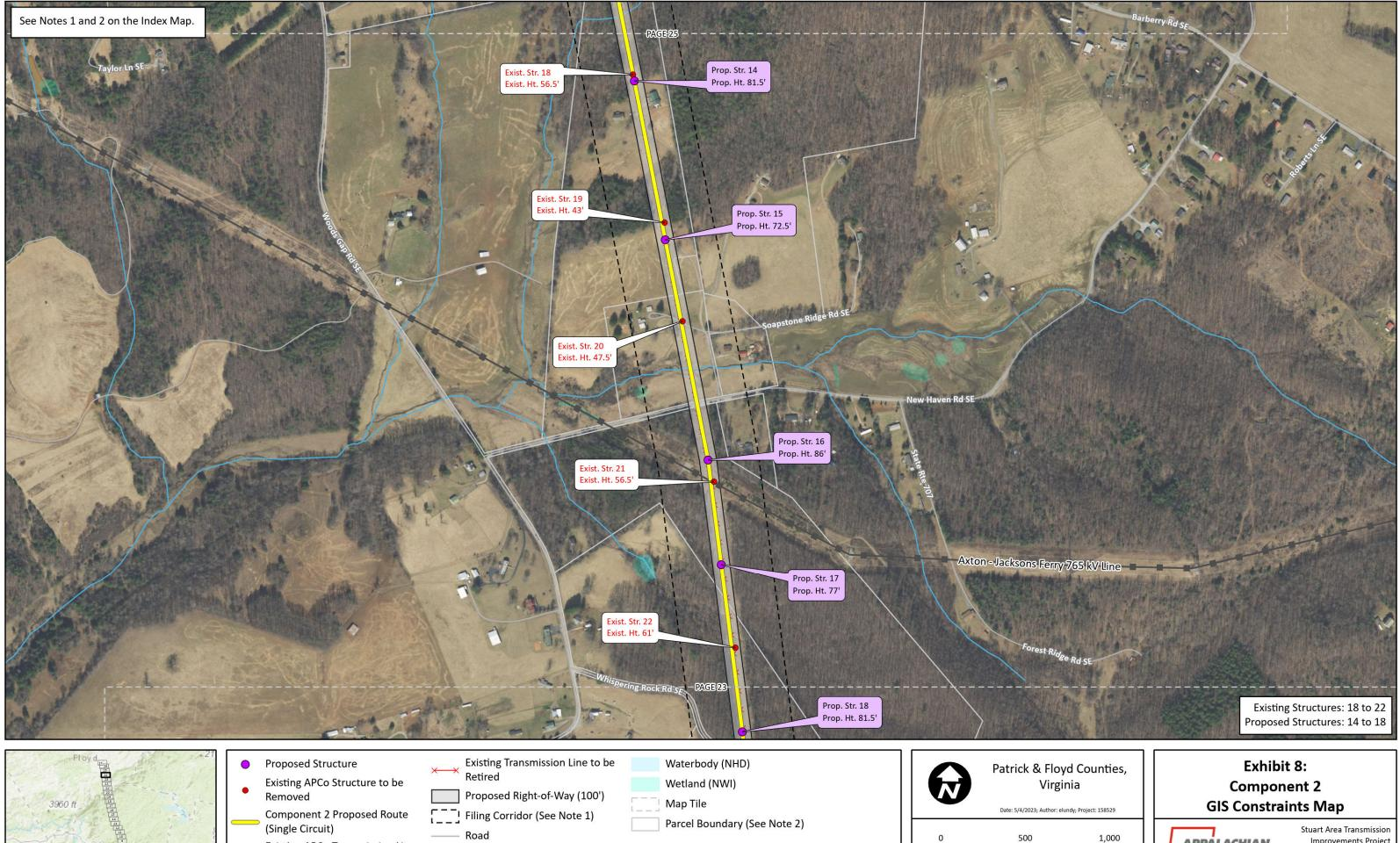
Date: 5/4/2023; Author: elundy; Project: 158529

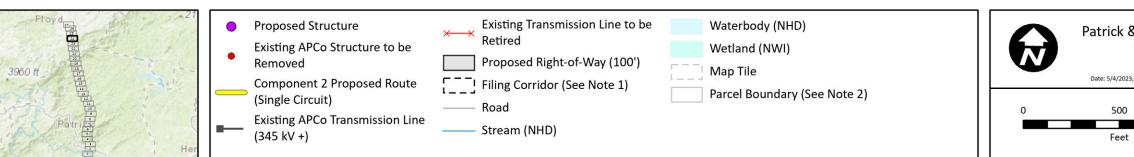
1,000

Map 23 of 27



APPALACHIAN POWER An ALP Company

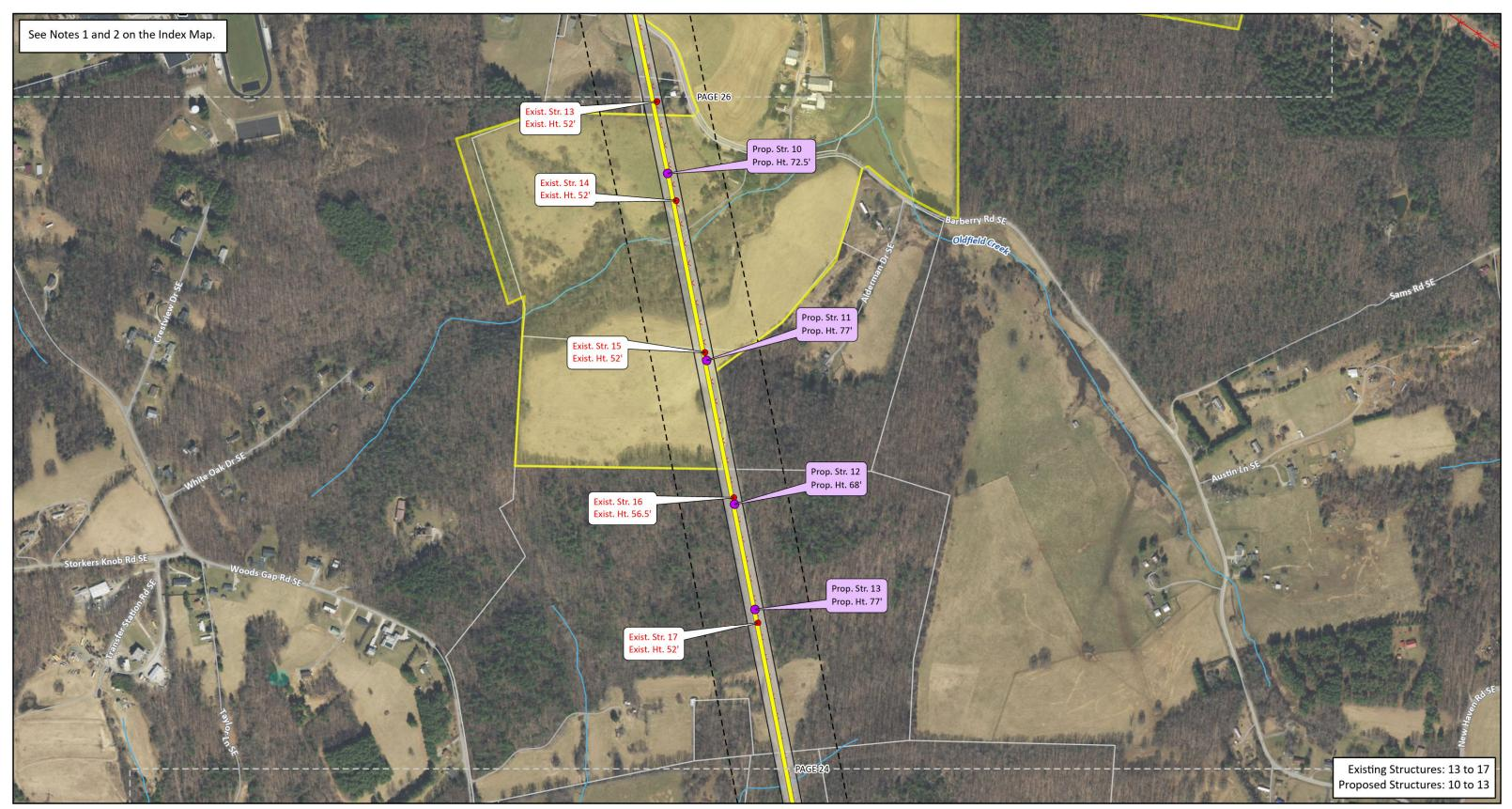




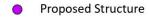
APPALACHIAN POWER An AEP Company

Map 24 of 27

Improvements Project Component 2: Mayo River (Stuart) to Floyd Transmission Improvements







.

- Existing APCo Structure to be Removed
- Component 2 Proposed Route (Single Circuit)
- Existing Transmission Line to be Retired
- Proposed Right-of-Way (100') Filing Corridor (See Note 1)

School

Road


Stream (NHD)

1

- - **VOF** Easement

Wetland (NWI)

- Map Tile
- Parcel Boundary (See Note 2)



Patrick & Floyd Counties, Virginia

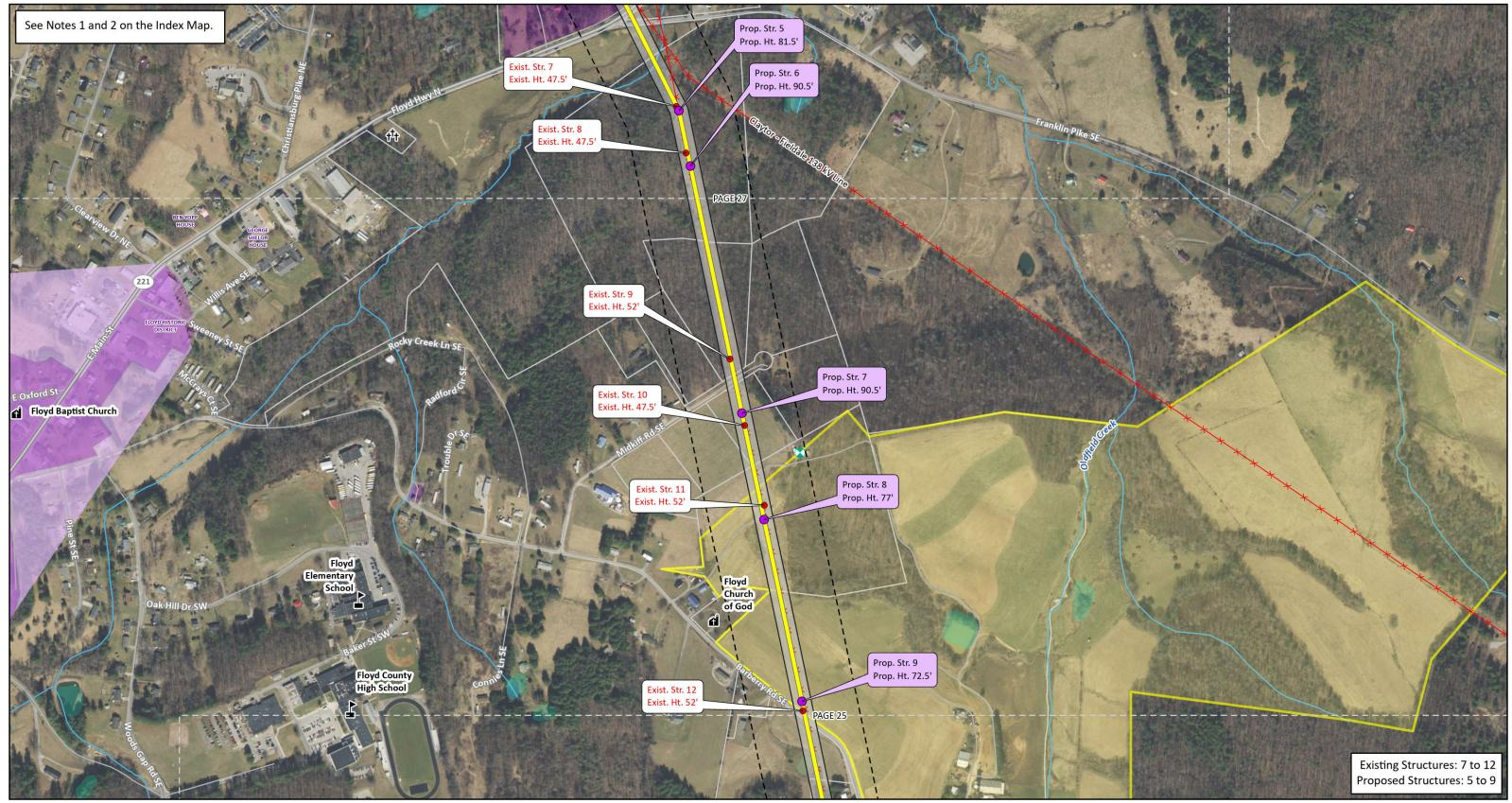
Date: 5/4/2023; Author: elundy; Project: 158529

1,000

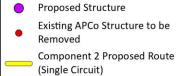
Map 25 of 27

Exhibit 8: Component 2 **GIS Constraints Map**









Existing Transmission Line to be Retired

Proposed Right-of-Way (100') Filing Corridor (See Note 1)

fÎ Place of Worship


1 School

††† Cemetery

Cell Tower (FCC) =____ Highway

- Road - Stream (NHD) Waterbody (NHD)

Wetland (NWI)





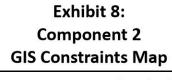


Patrick & Floyd Counties, Virginia

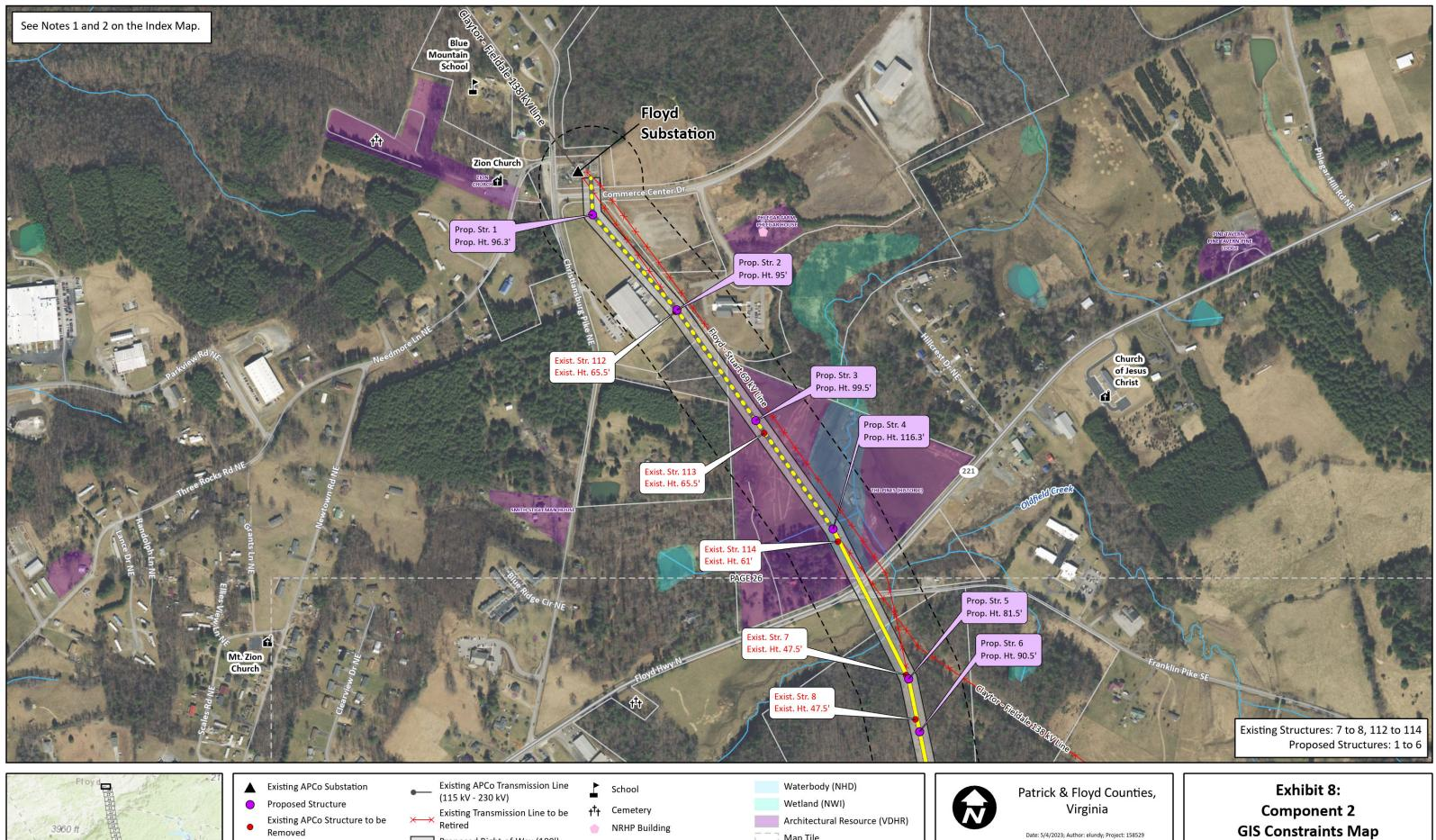
Date: 5/4/2023; Author: elundy; Project: 158529

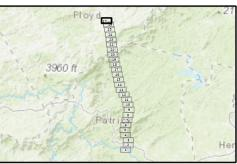
1,000

Map 26 of 27



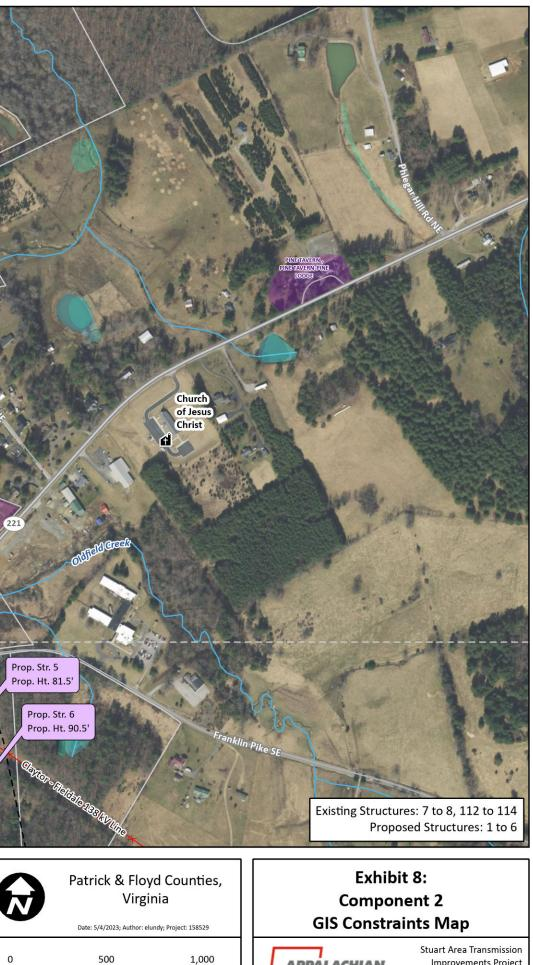






Existing APCo Substati
Proposed Structure

- Component 2 Proposed Route
- (Single Circuit) Component 2 Proposed Route (Double Circuit)
- Proposed Right-of-Way (100') Filing Corridor (See Note 1) A Place of Worship
- =____ Highway ----- Road —— Stream (NHD)
- Map Tile Parcel Boundary (See Note 2)



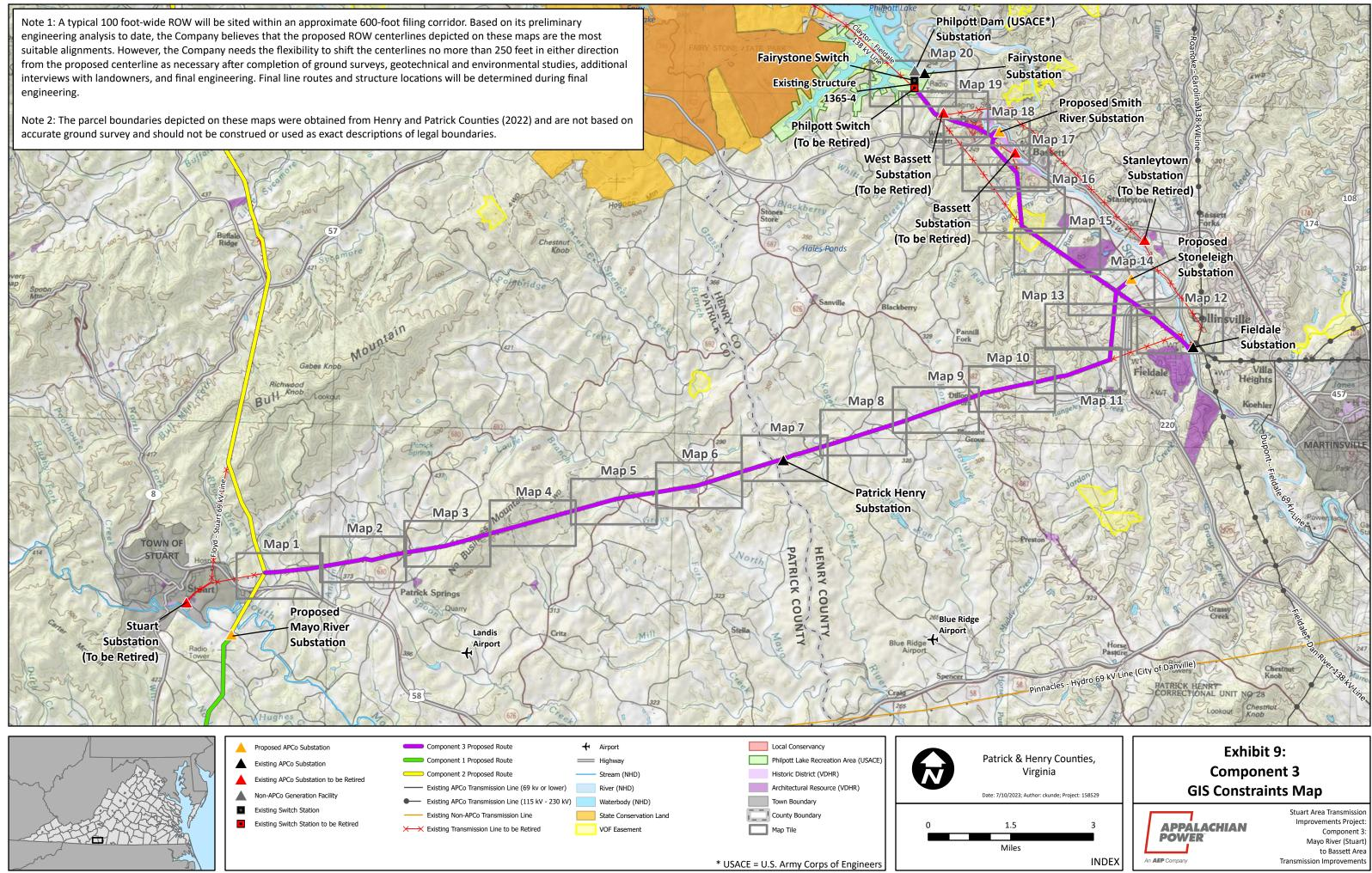




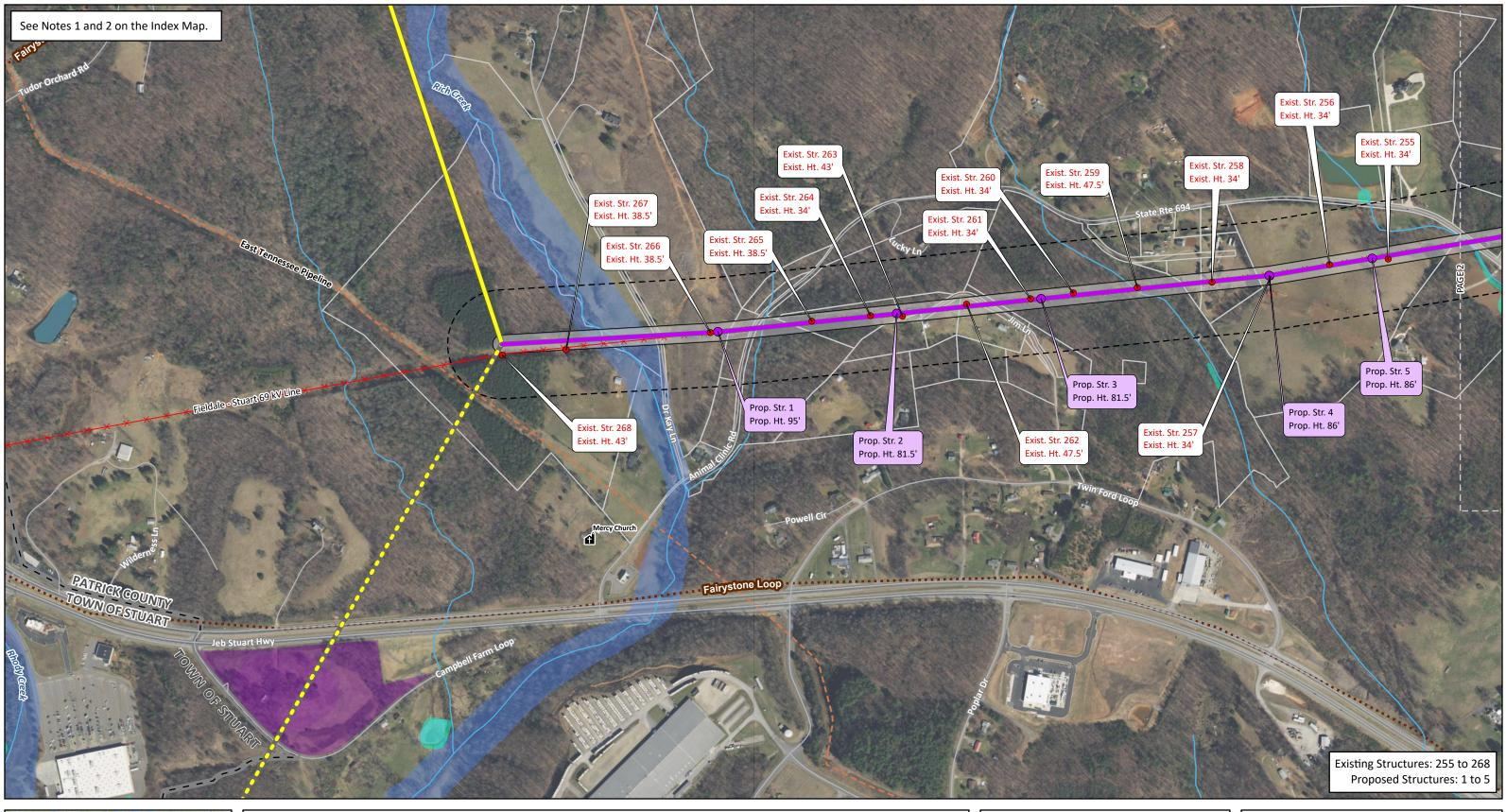
Map 27 of 27

Improvements Project Component 2: Mayo River (Stuart) to Floyd Transmission Improvements

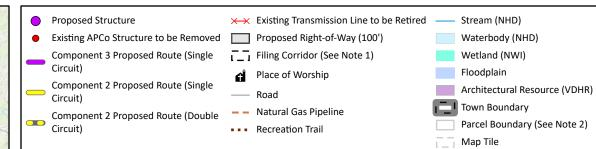
Exhibit 9: Component 3 GIS Constraints Map

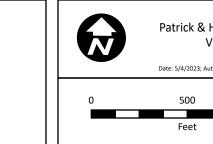


USACE =	U.S.	Armv	Corps	of	Engin
00/102	0.0.	,,	001 05	<u>.</u>	B









Patrick & Henry Counties, Virginia

Date: 5/4/2023; Author: elundy; Project: 158529

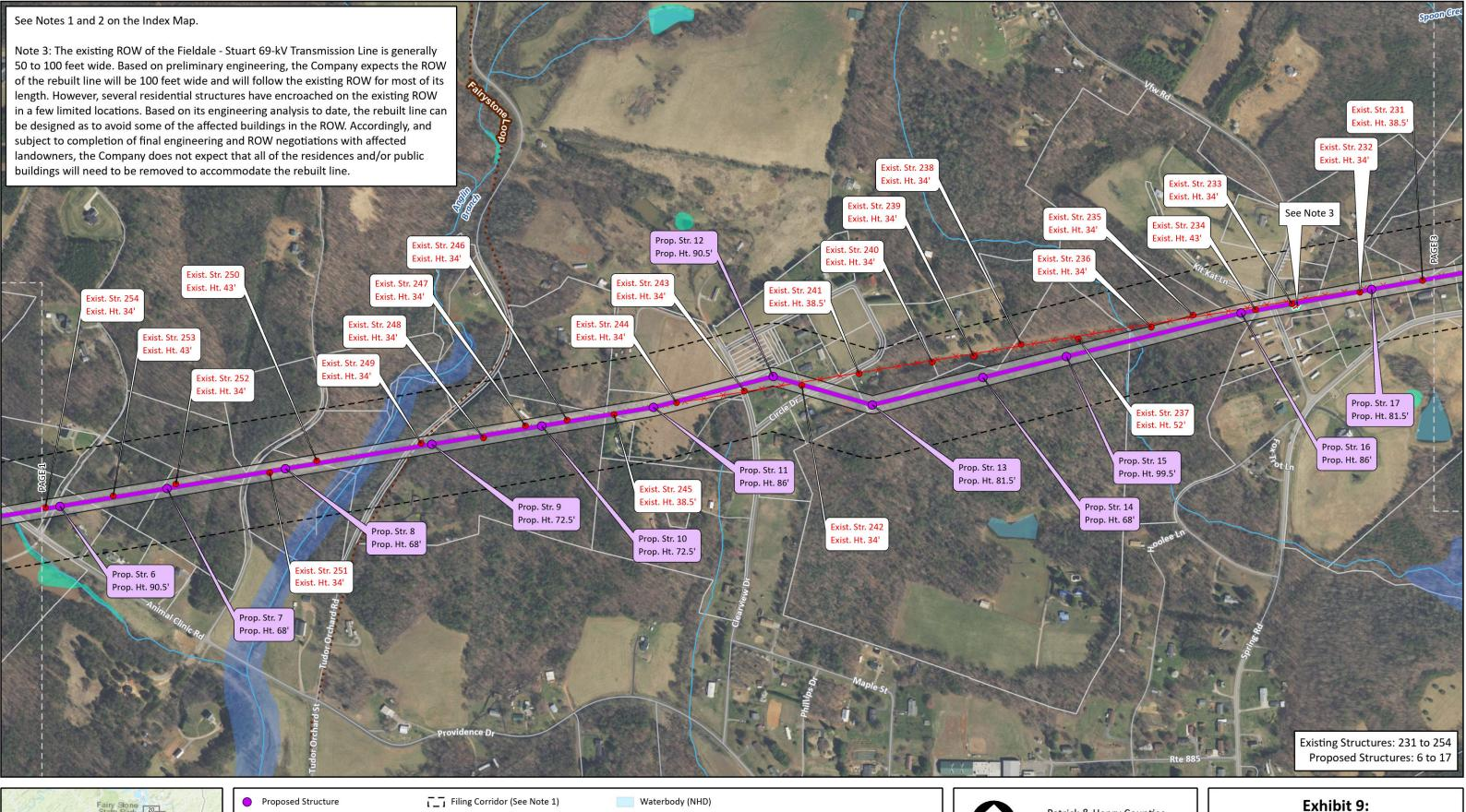
1,000

Map 1 of 20





50 to 100 feet wide. Based on preliminary engineering, the Company expects the ROW of the rebuilt line will be 100 feet wide and will follow the existing ROW for most of its length. However, several residential structures have encroached on the existing ROW in a few limited locations. Based on its engineering analysis to date, the rebuilt line can be designed as to avoid some of the affected buildings in the ROW. Accordingly, and subject to completion of final engineering and ROW negotiations with affected landowners, the Company does not expect that all of the residences and/or public buildings will need to be removed to accommodate the rebuilt line.






Circuit)

Existing APCo Structure to be Removed Component 3 Proposed Route (Single

Proposed Right-of-Way (100')

- Residential Structure (within proposed 100' ROW) (See Note 3)
- Road ← X Existing Transmission Line to be Retired ••• Recreation Trail
 - Stream (NHD)

- Wetland (NWI)
- Floodplain
- Parcel Boundary (See Note 2)
- ____ Map Tile

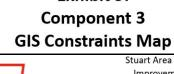


Patrick & Henry Counties, Virginia

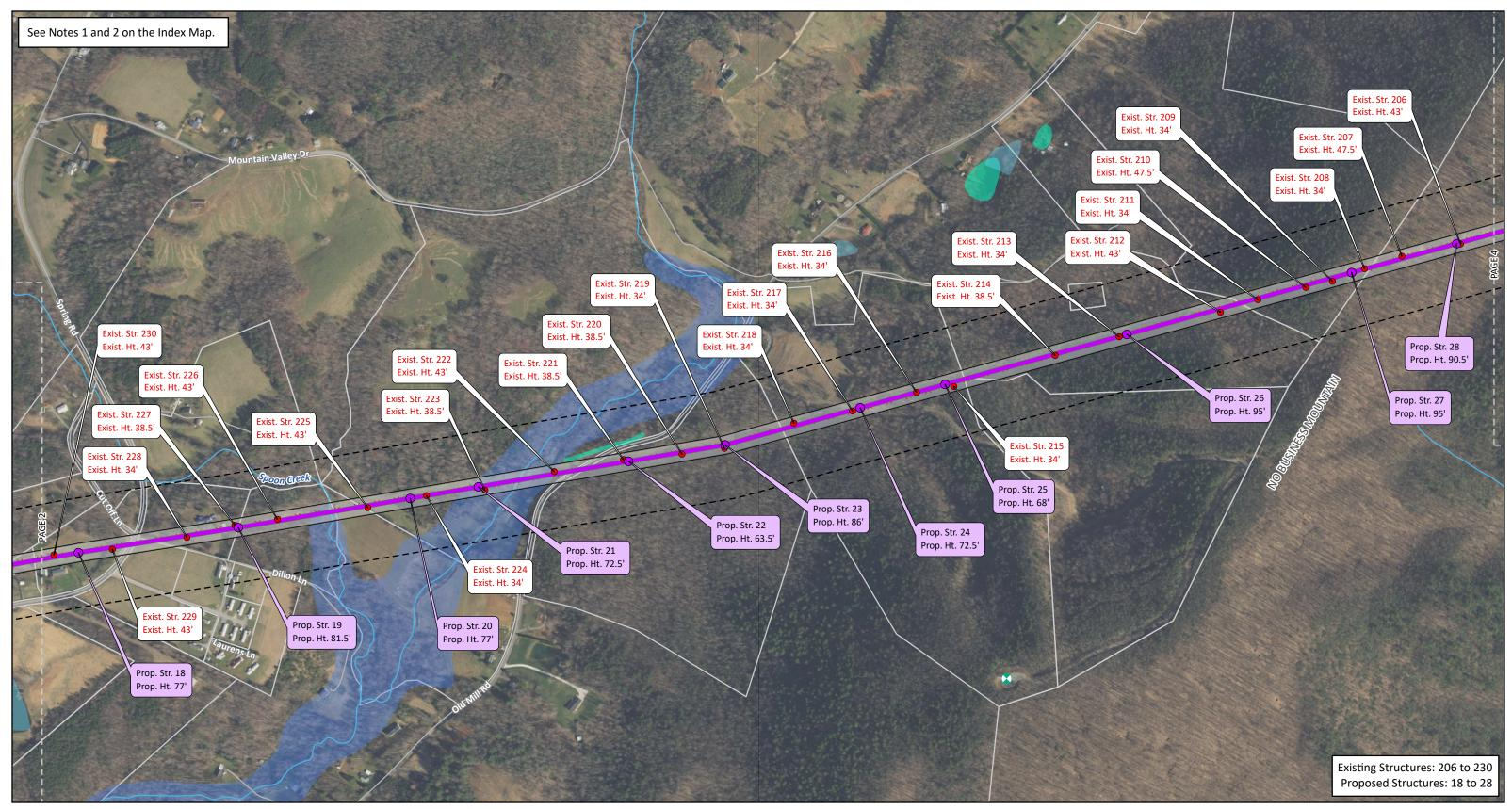
Date: 5/4/2023; Author: elundy; Project: 158529

1,000

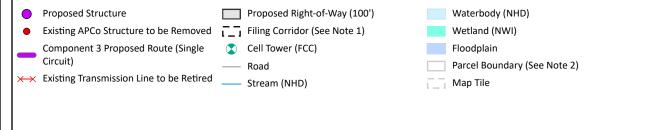
Map 2 of 20




APPALACHIAN POWER An AEP Company









Patrick & Henry Counties, Virginia

Date: 5/4/2023; Author: elundy; Project: 158529

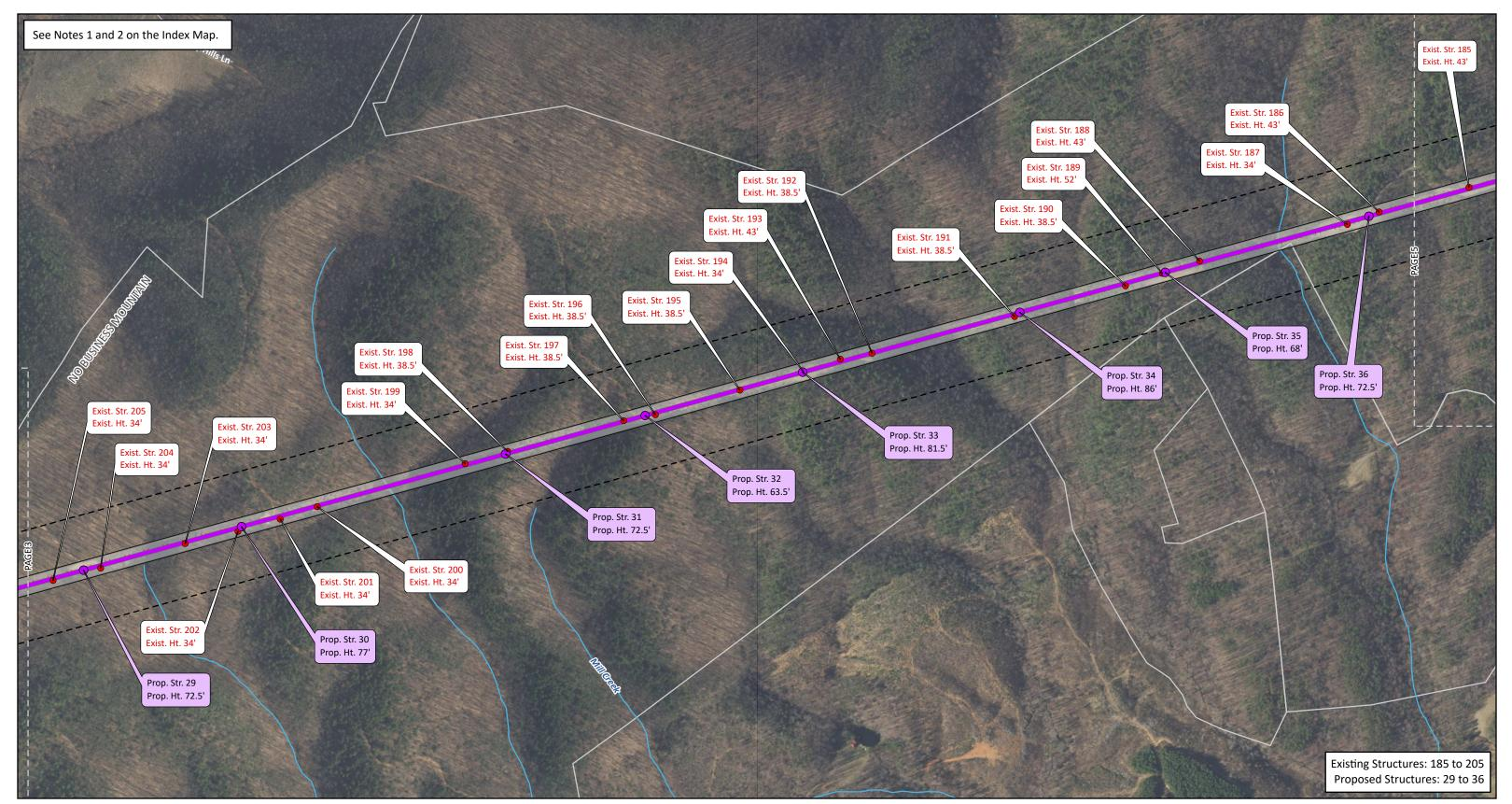
1,000

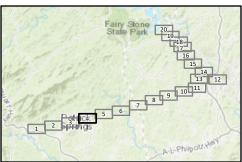
Map 3 of 20



An AEP Company

Exhibit 9:






Proposed Structure

Circuit)

Filing Corridor (See Note 1)

____ Map Tile

- Existing APCo Structure to be Removed —— Road
- Component 3 Proposed Route (Single ---- St
- ← X Existing Transmission Line to be Retired
- Proposed Right-of-Way (100')
- ----- Stream (NHD)
- Parcel Boundary (See Note 2)



Patrick & Henry Counties, Virginia

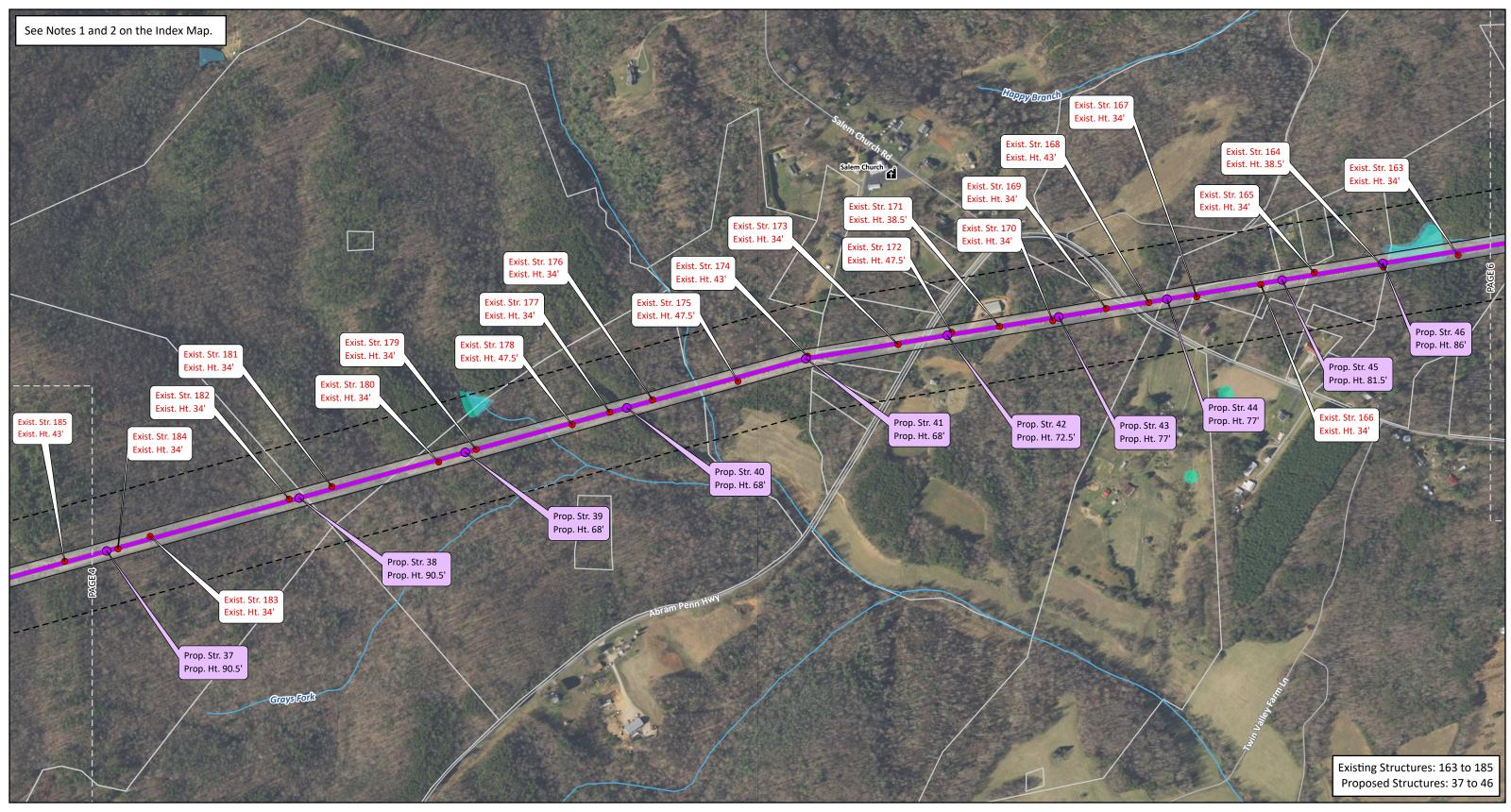
Date: 5/4/2023; Author: elundy; Project: 158529

1,000

Map 4 of 20



APPALACHIAN POWER An AEP Company



- Proposed Structure Proposed Right-of-Way (100') Waterbody (NHD) Existing APCo Structure to be Removed Filing Corridor (See Note 1) Wetland (NWI) Component 3 Proposed Route (Single Parcel Boundary (See Note 2) Place of Worship Circuit) Map Tile Road \times Existing Transmission Line to be Retired - Stream (NHD) 500 0 Feet

Patrick & Henry Counties, Virginia

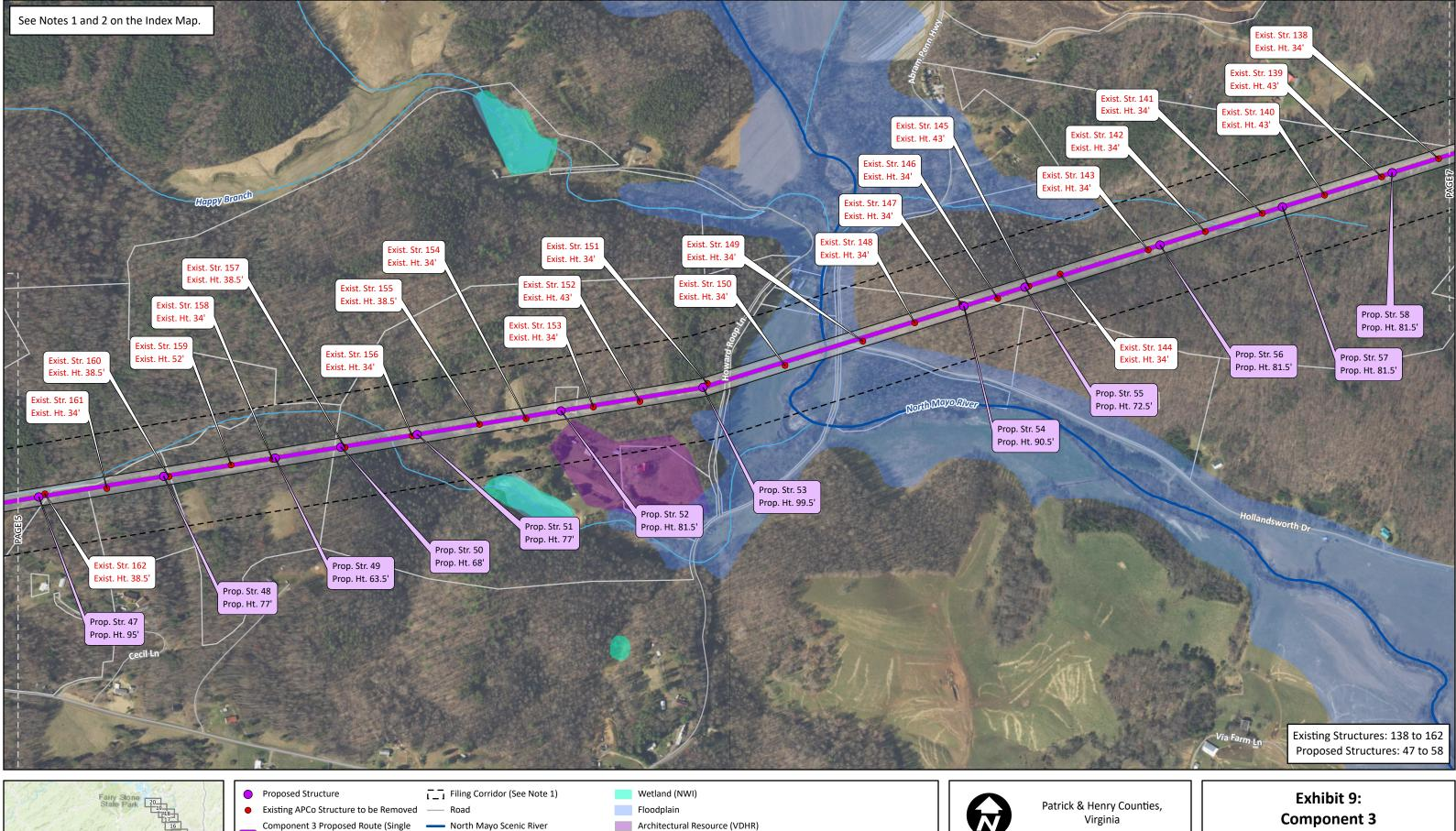
Date: 5/4/2023; Author: elundy; Project: 158529

1,000

Map 5 of 20







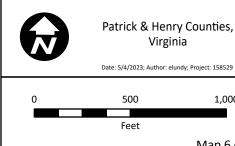


Circuit)

- ---- North Mayo Scenic River
- Proposed Right-of-Way (100')
- Stream (NHD)
- ← X Existing Transmission Line to be Retired

- Waterbody (NHD)

- - Architectural Resource (VDHR)
 - ____ Map Tile
 - Parcel Boundary (See Note 2)



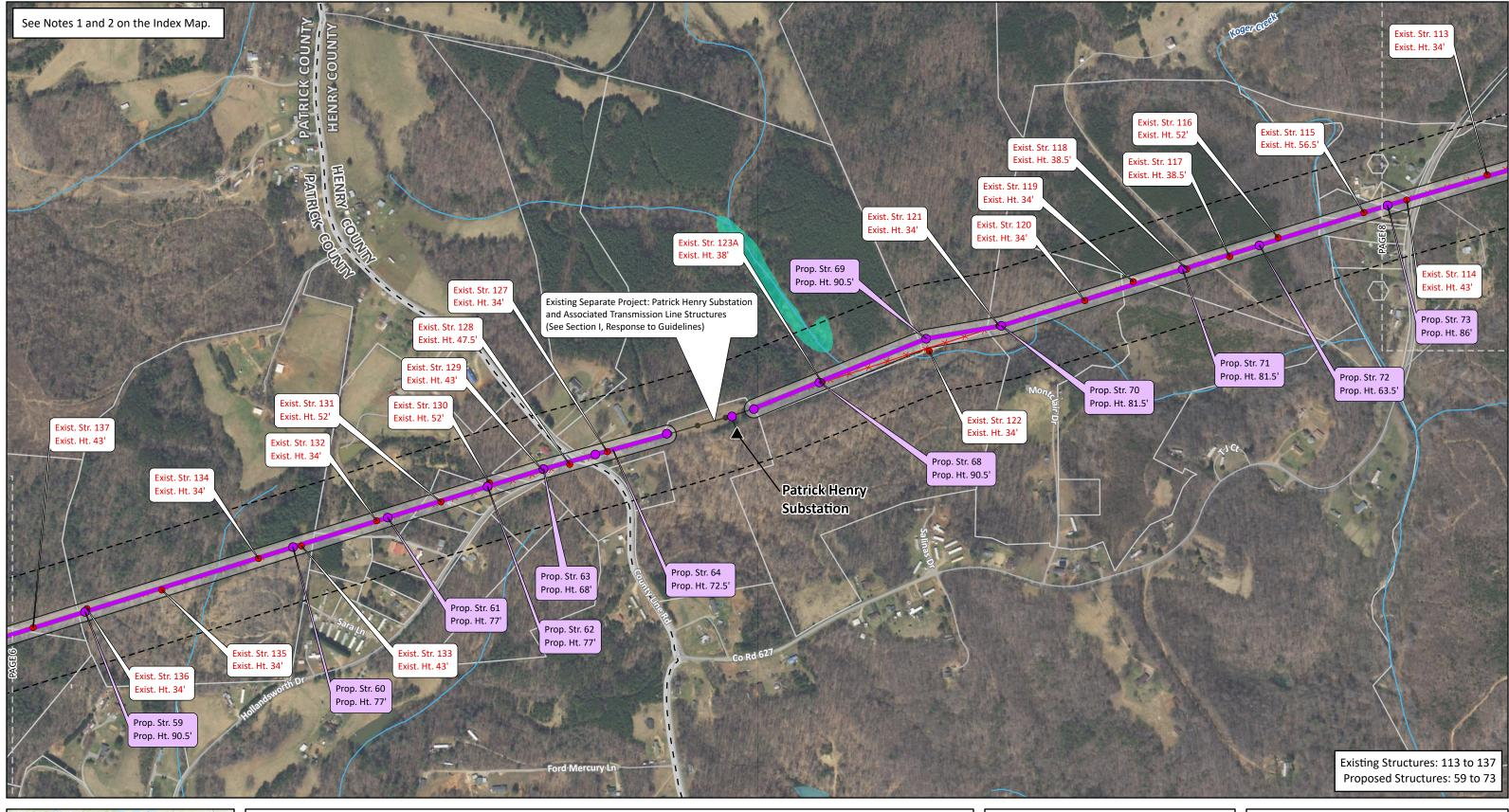
Component 3 GIS Constraints Map



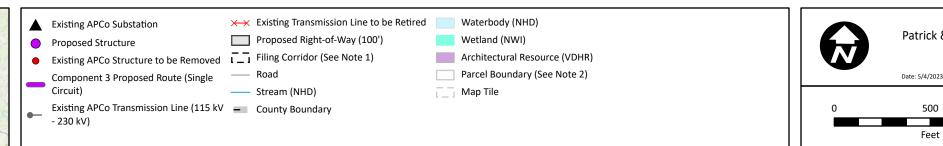
Stuart Area Transmission Improvements Project: Component 3 Mayo River (Stuart) to Bassett Area Transmission Improvements

Map 6 of 20

1,000







Patrick & Henry Counties, Virginia

Date: 5/4/2023; Author: elundy; Project: 158529

500

1,000

Map 7 of 20

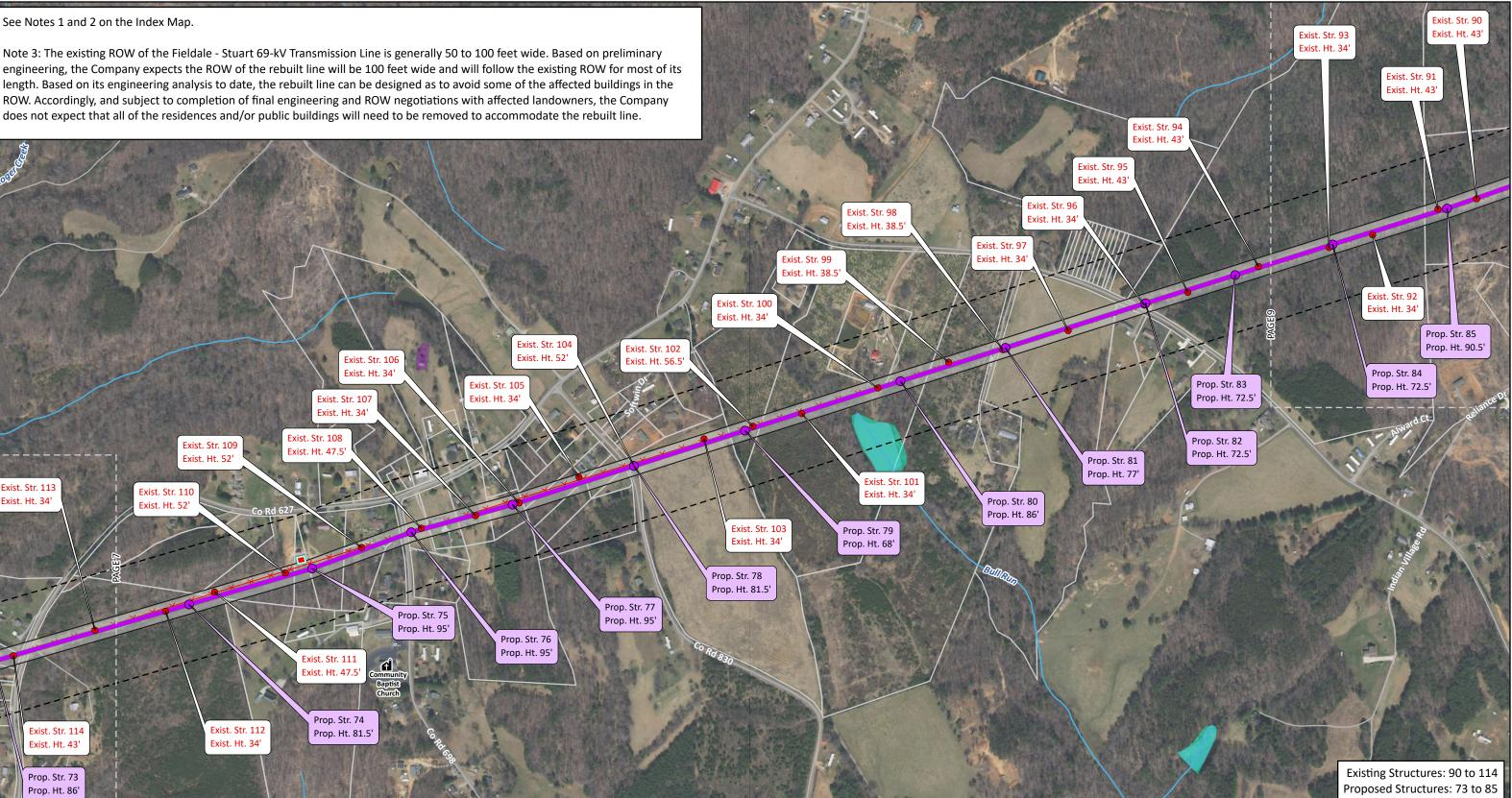


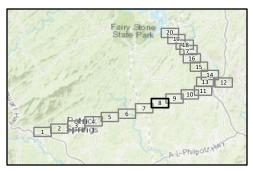
An AEP Company

Exhibit 9:


See Notes 1 and 2 on the Index Map.

engineering, the Company expects the ROW of the rebuilt line will be 100 feet wide and will follow the existing ROW for most of its length. Based on its engineering analysis to date, the rebuilt line can be designed as to avoid some of the affected buildings in the ROW. Accordingly, and subject to completion of final engineering and ROW negotiations with affected landowners, the Company does not expect that all of the residences and/or public buildings will need to be removed to accommodate the rebuilt line.





Proposed Structure Filing Corridor (See Note 1) Waterbody (NHD) \bigcirc Existing APCo Structure to be Removed Residential Structure (within proposed Wetland (NWI) 100' ROW) (See Note 3) Component 3 Proposed Route (Single Architectural Resource (VDHR) Circuit) Place of Worship Parcel Boundary (See Note 2) ← × Existing Transmission Line to be Retired Road ____ Map Tile Proposed Right-of-Way (100') — Stream (NHD)



Patrick & Henry Counties, Virginia

Date: 5/4/2023; Author: elundy; Project: 158529

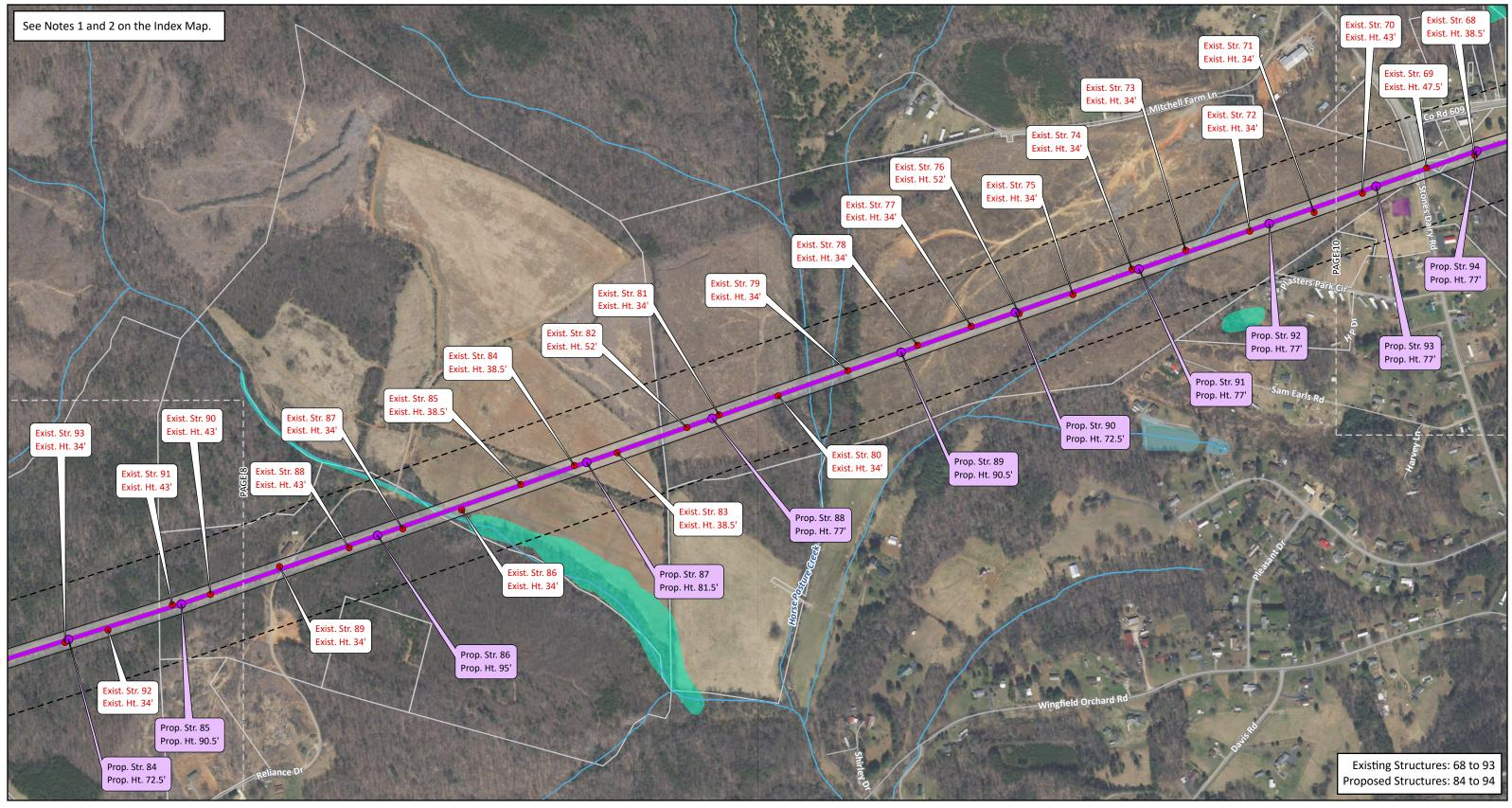
1,000

Map 8 of 20



An AEP Company

Exhibit 9:



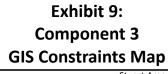


Patrick & Henry Counties, Virginia

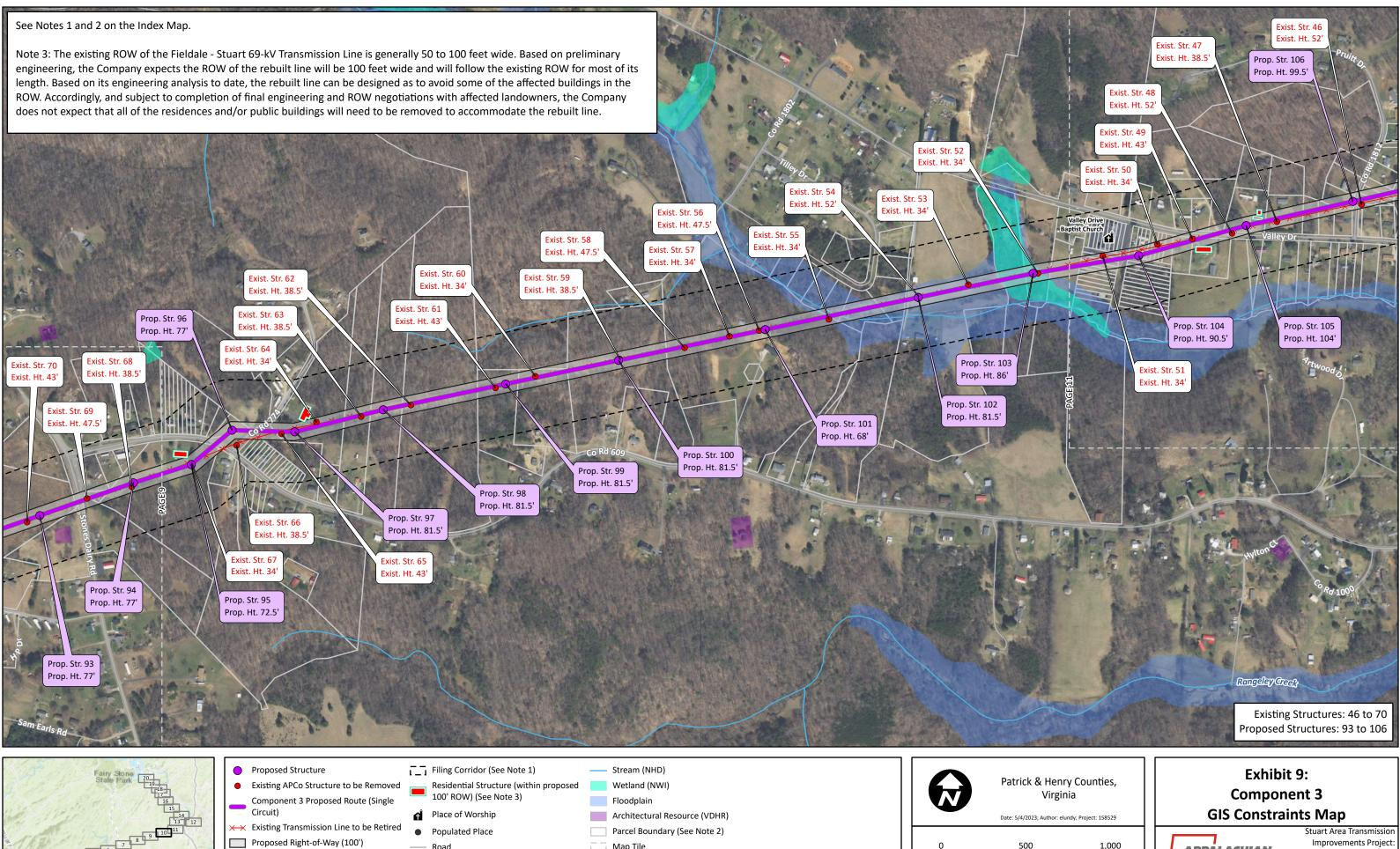
Date: 5/4/2023; Author: elundy; Project: 158529

1,000

Map 9 of 20





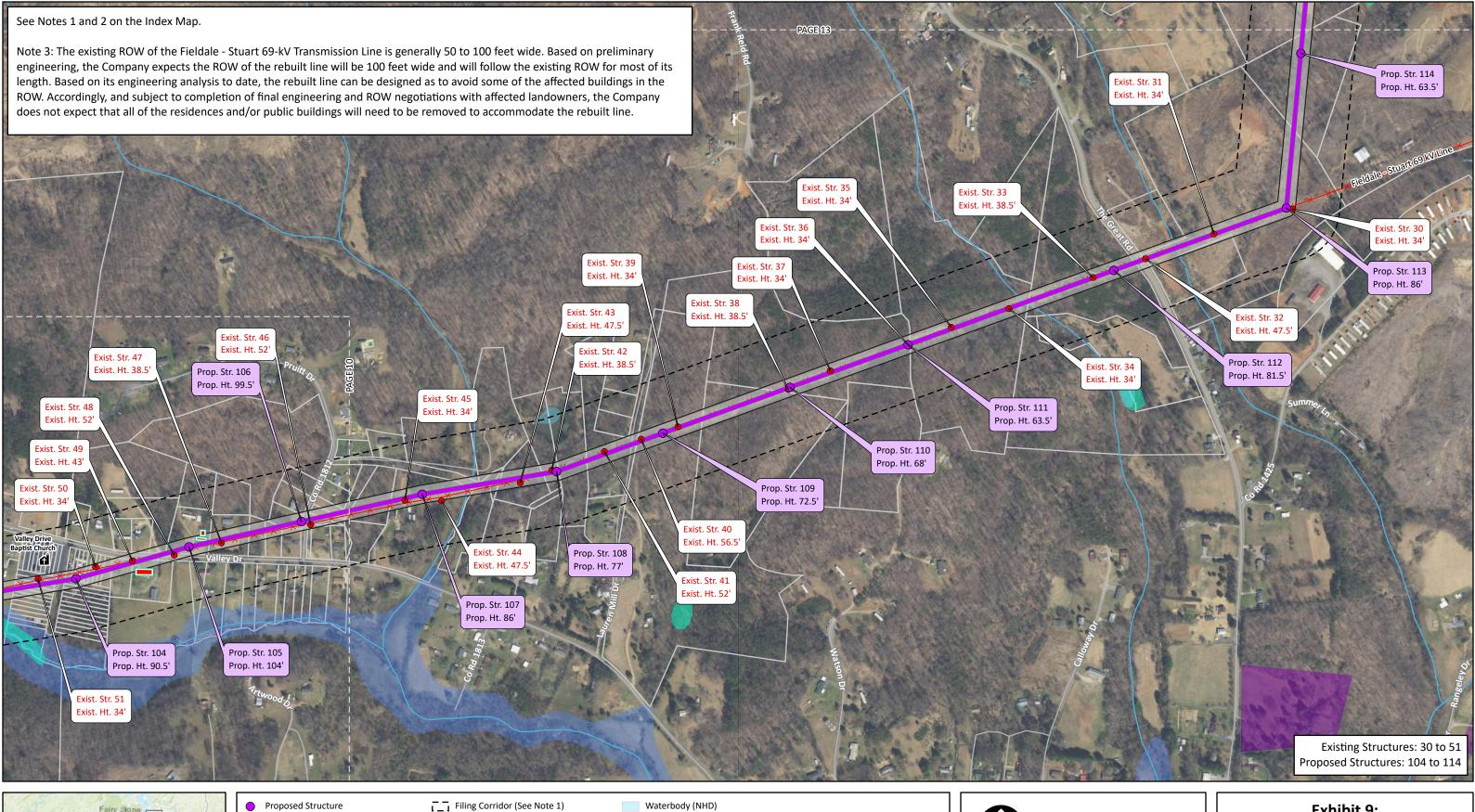


- 1 2 pHr.ck 5 6 7 8 9 10 11 -A-L-Philpott, Ha
- Proposed Right-of-Way (100') 500 Map Tile ----- Road Feet

Map 10 of 20




Improvements Project: Component 3 Mayo River (Stuart to Bassett Area Transmission Improvements





Filing Corridor (See Note 1) Existing APCo Structure to be Removed Residential Structure (within proposed Wetland (NWI) 100' ROW) (See Note 3) Component 3 Proposed Route (Single Floodplain Circuit) Place of Worship Architectural Resource (VDHR) ← × Existing Transmission Line to be Retired Road Parcel Boundary (See Note 2) Proposed Right-of-Way (100') Map Tile — Stream (NHD)



Patrick & Henry Counties, Virginia

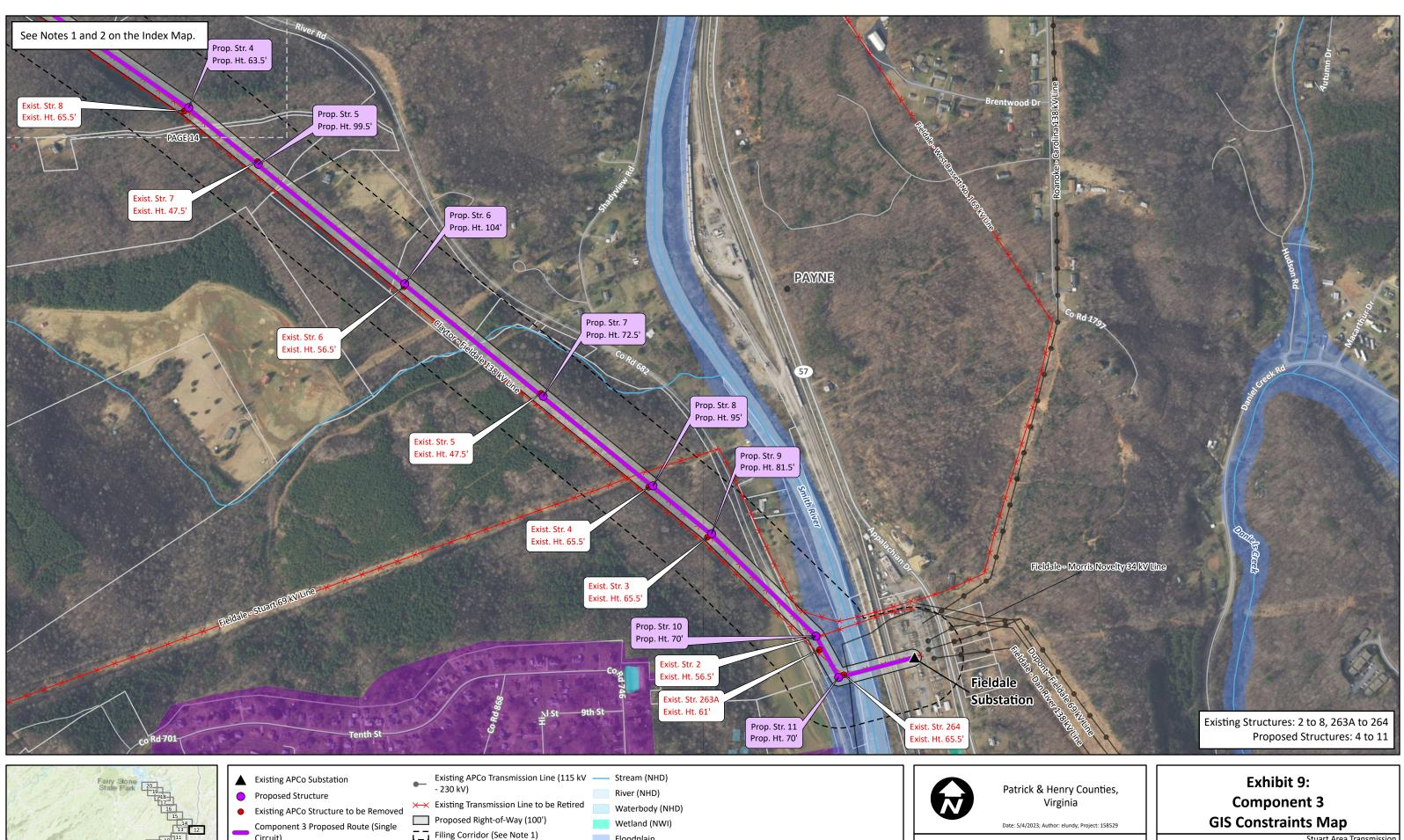
Date: 5/4/2023; Author: elundy; Project: 158529

1,000

Map 11 of 20



APPALACHIAN POWER An AEP Company





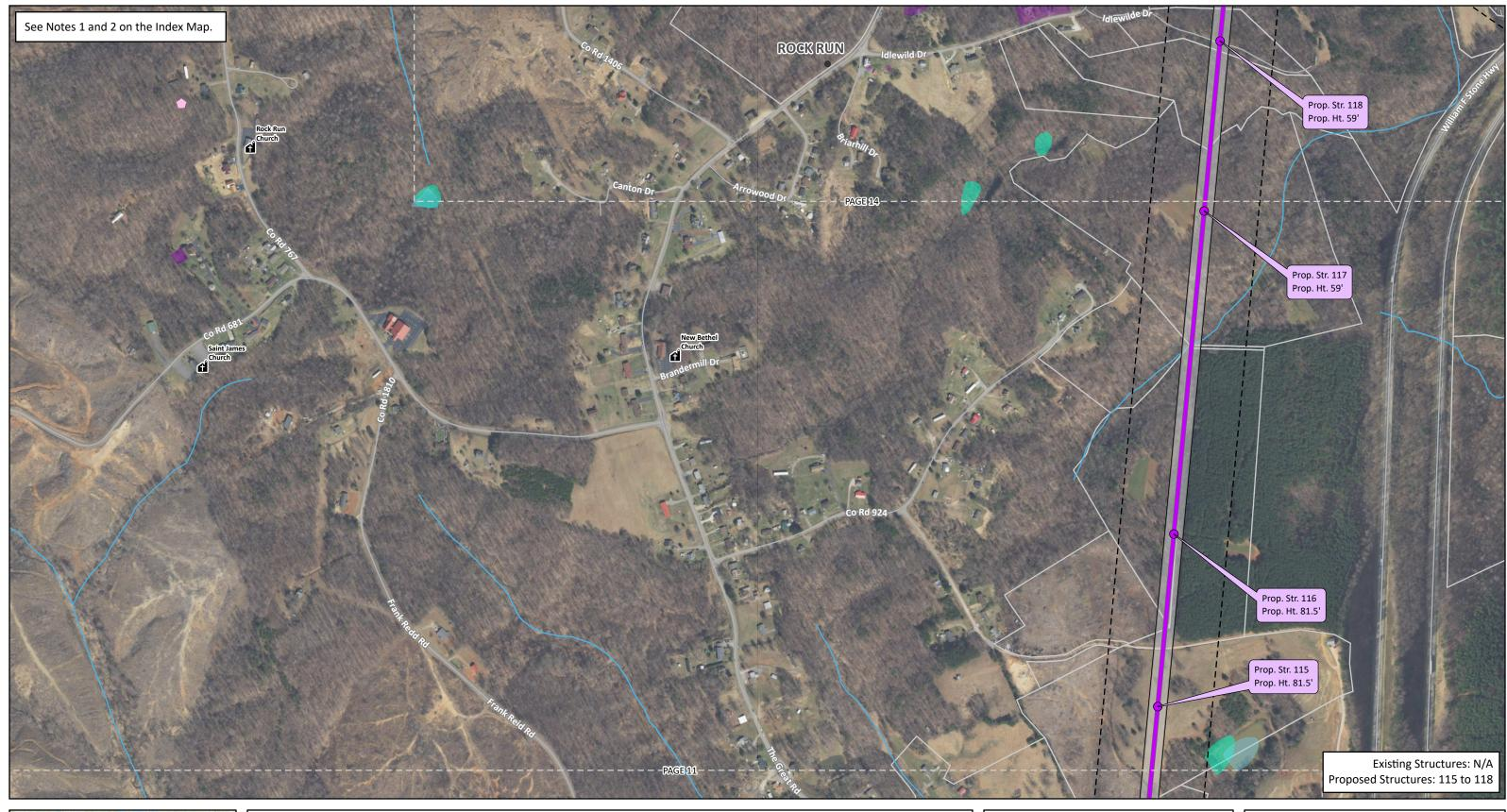




Stuart Area Transmission Improvements Project: Component 3 Mayo River (Stuart) to Bassett Area Transmission Improvements

Map 12 of 20

1,000



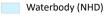


- Proposed Structure
 Component 3 Proposed Route (Single
- Circuit)
 Circuit
 Proposed Right-of-Way (100')
 Circuit Filing Corridor (See Note 1)
- ----- Road ----- Stream (NHD)

Place of Worship


Populated Place

NRHP Building



- Wetland (NWI)
- Architectural Resource (VDHR)
- Parcel Boundary (See Note 2)





Patrick & Henry Counties, Virginia

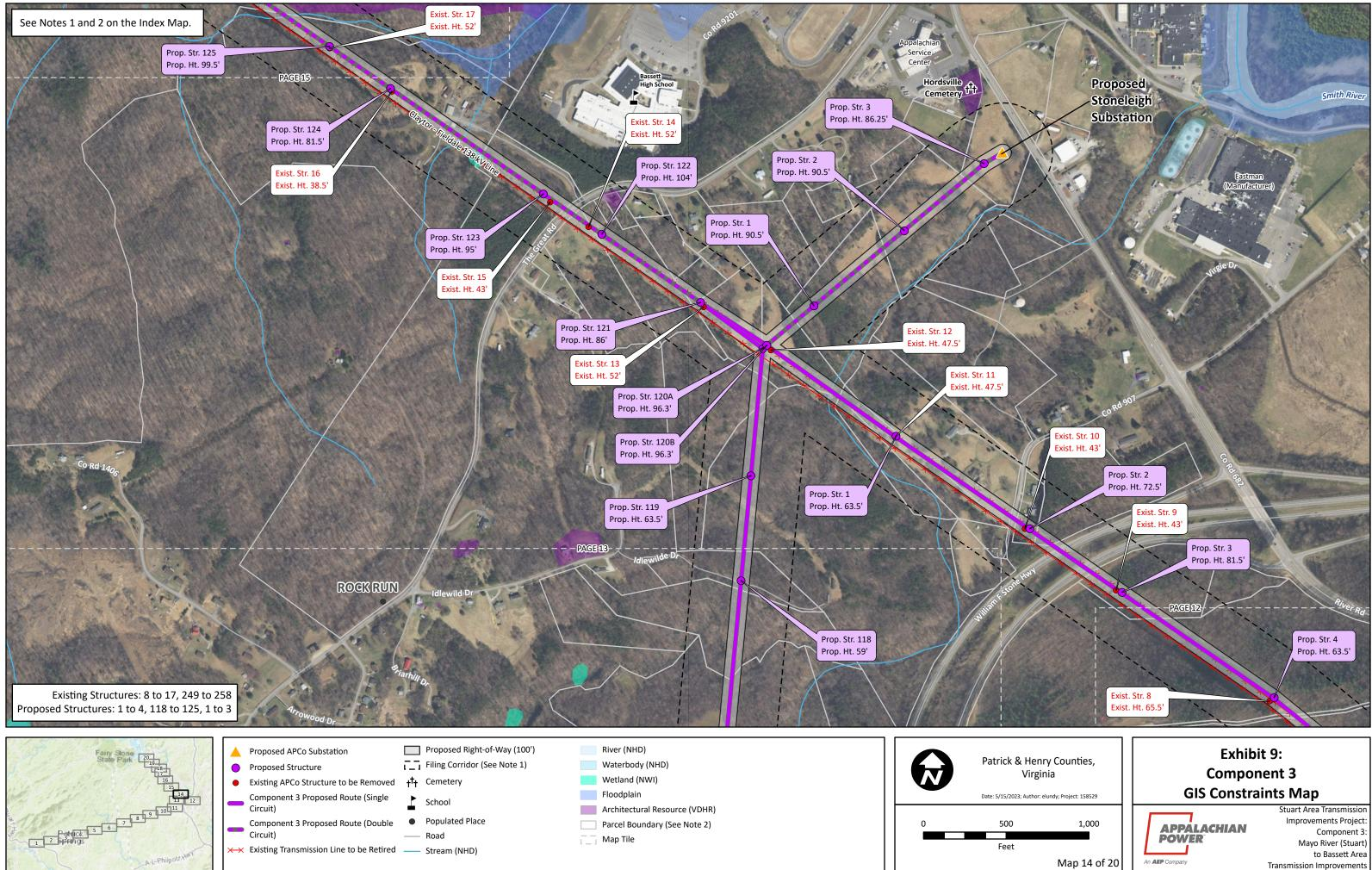
Date: 5/4/2023; Author: elundy; Project: 158529

1,000

Map 13 of 20



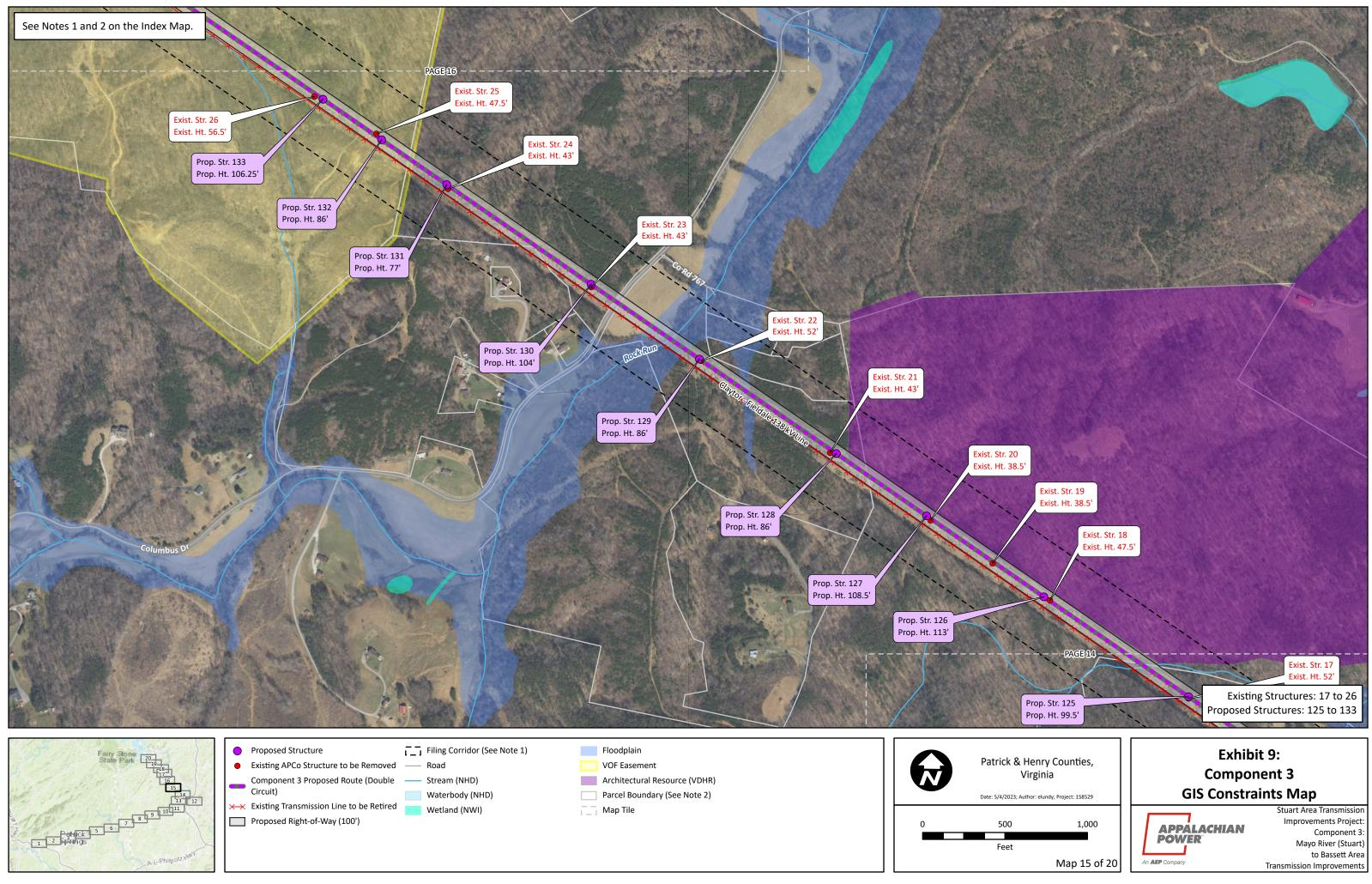






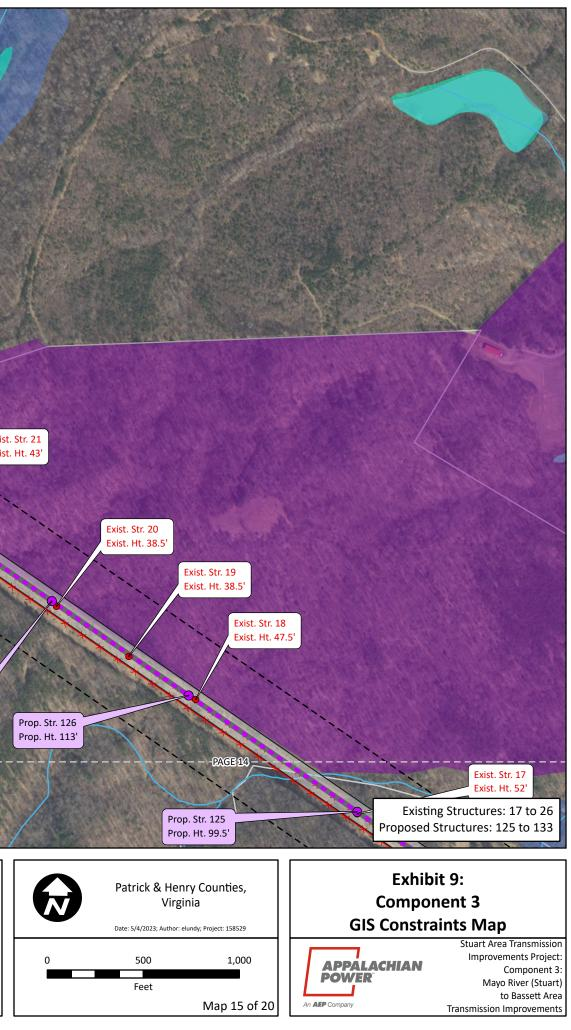


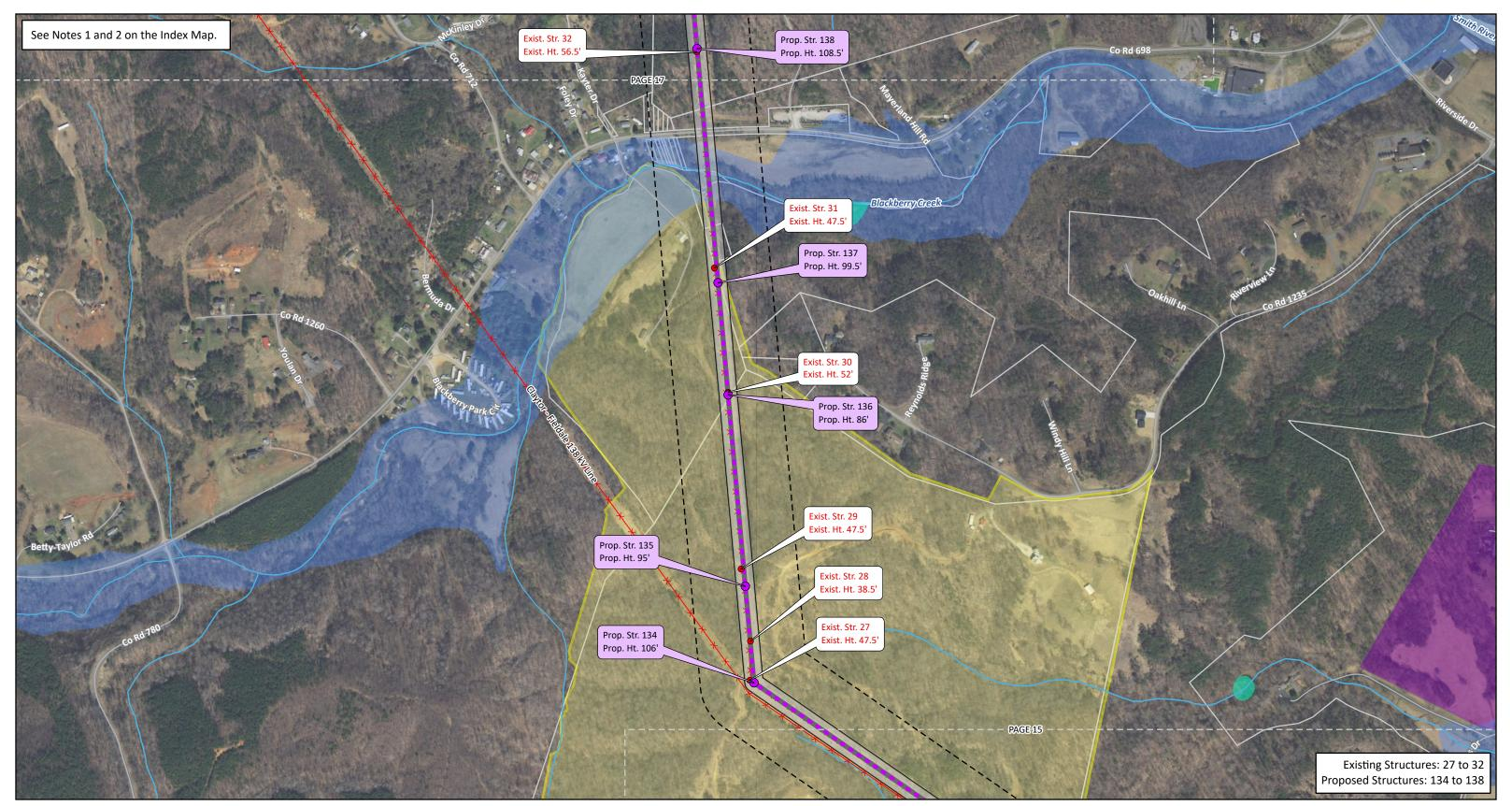




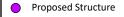












Filing Corridor (See Note 1)

- Existing APCo Structure to be Removed Road
- Component 3 Proposed Route (Double Circuit) — Stream (NHD)


 \times Existing Transmission Line to be Retired Proposed Right-of-Way (100')

- River (NHD)
- Wetland (NWI)



- VOF Easement
- Architectural Resource (VDHR) Parcel Boundary (See Note 2)





Patrick & Henry Counties, Virginia

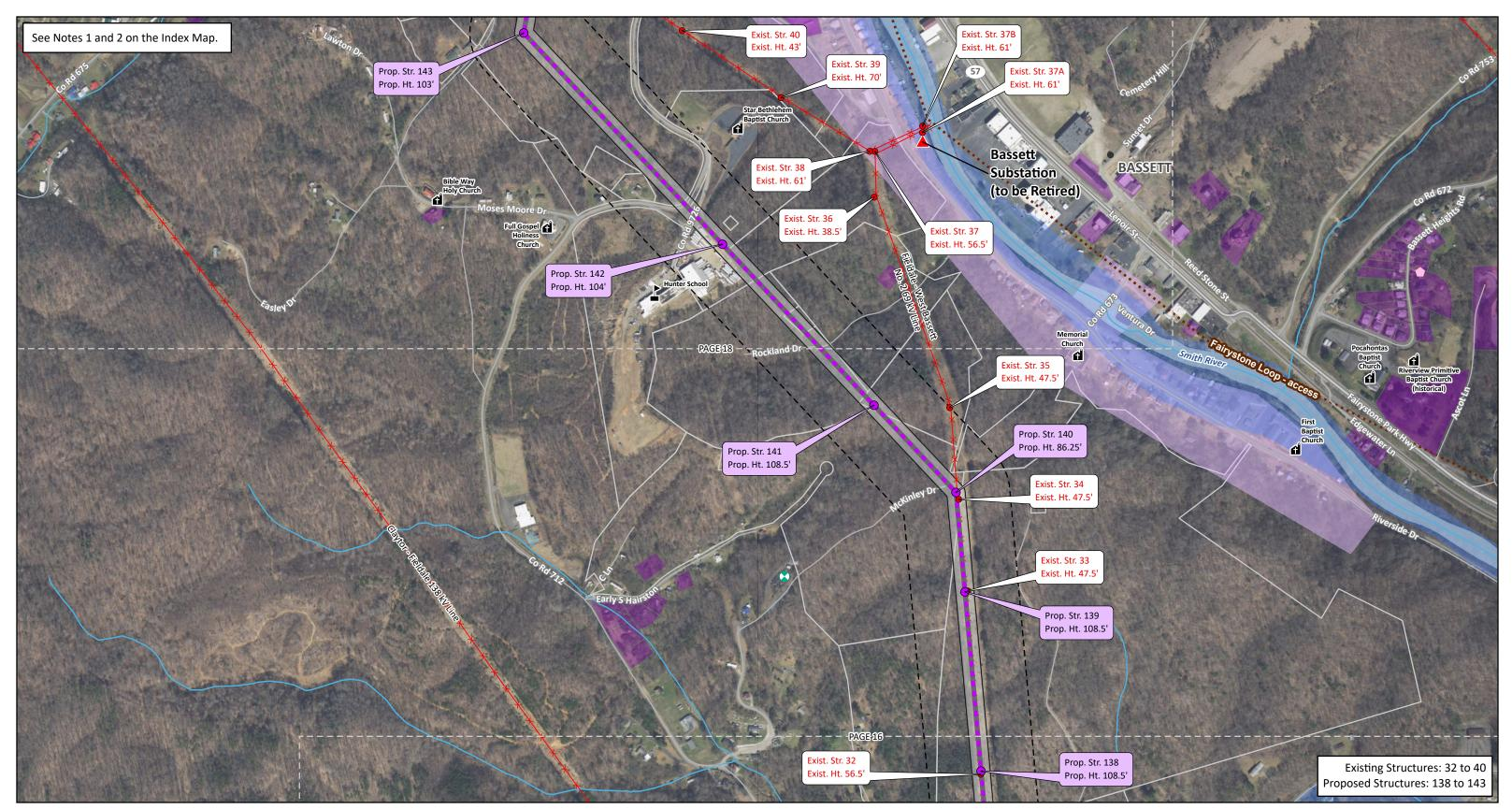
Date: 5/4/2023; Author: elundy; Project: 158529

1,000

Map 16 of 20

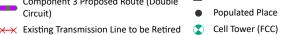
Exhibit 9: **Component 3 GIS Constraints Map**












- Proposed Right-of-Way (100')
 - NRHP Building









Patrick & Henry Counties, Virginia

Date: 5/4/2023; Author: elundy; Project: 158529

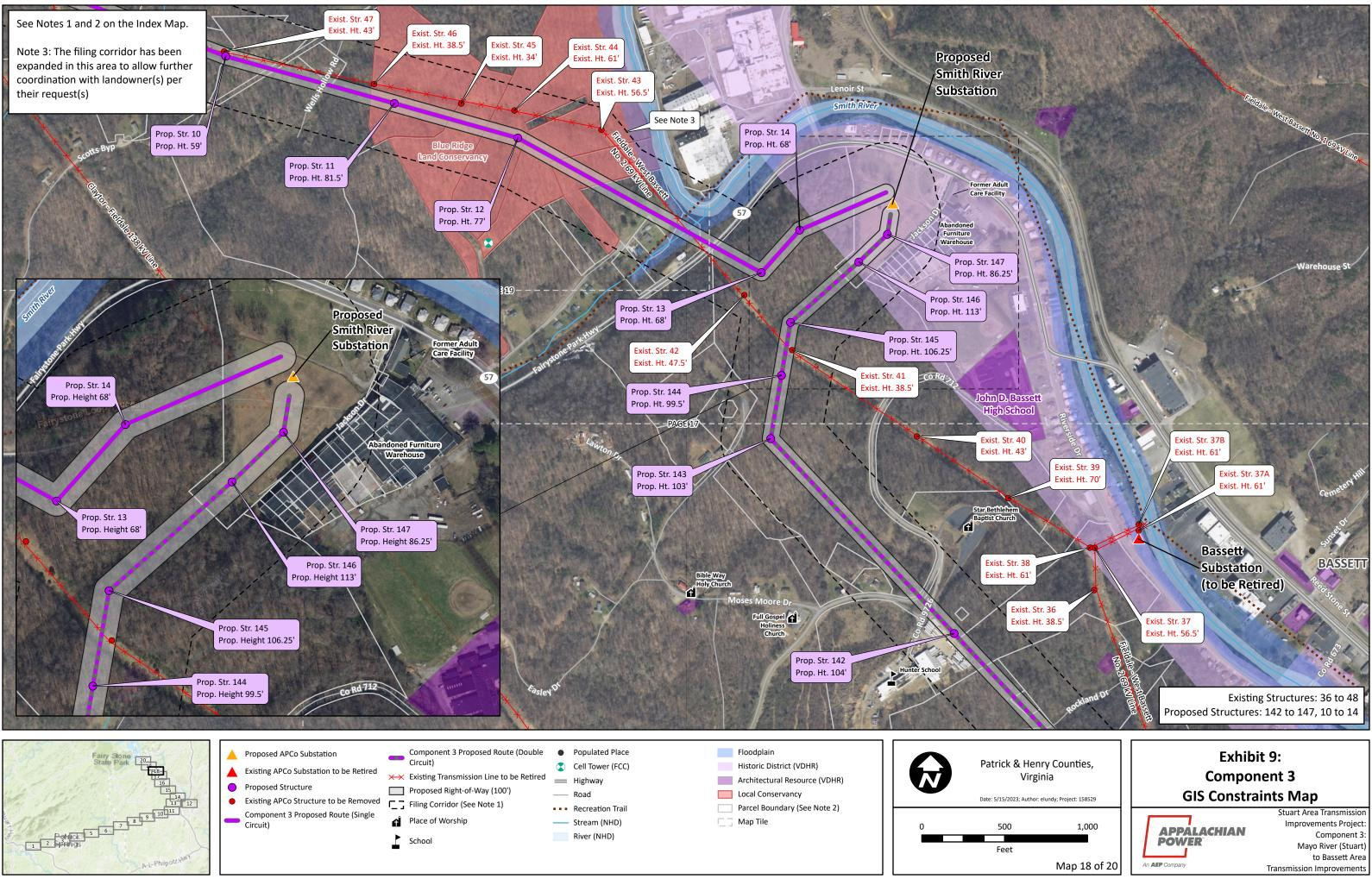
1,000

Map 17 of 20

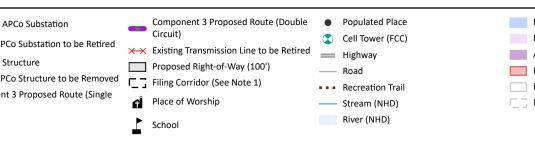


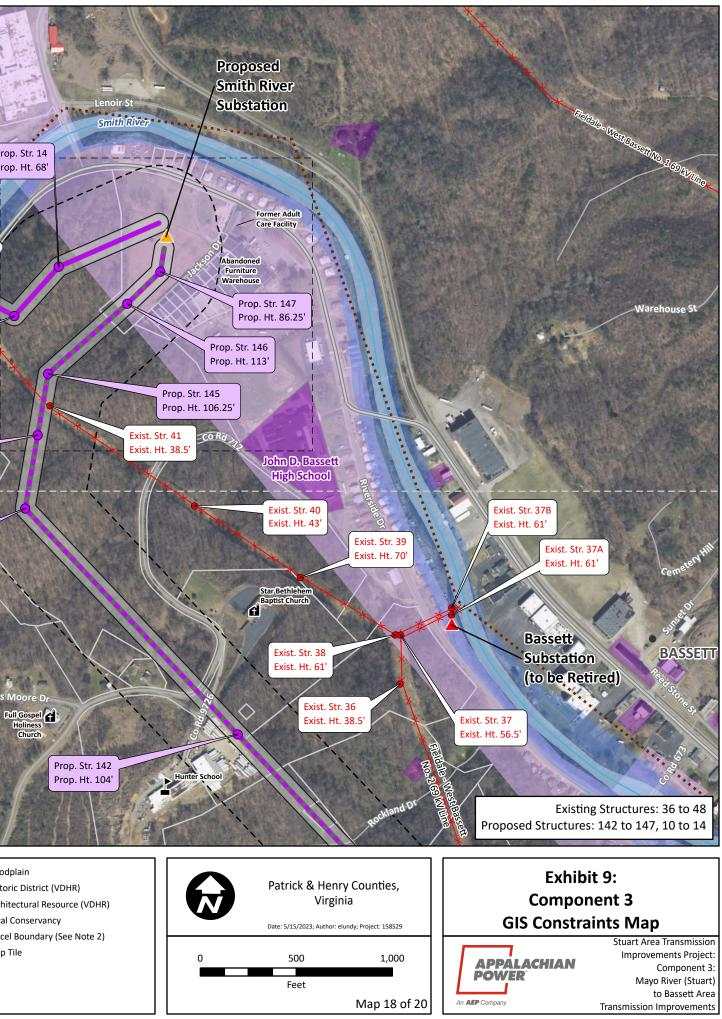
An AEP Company

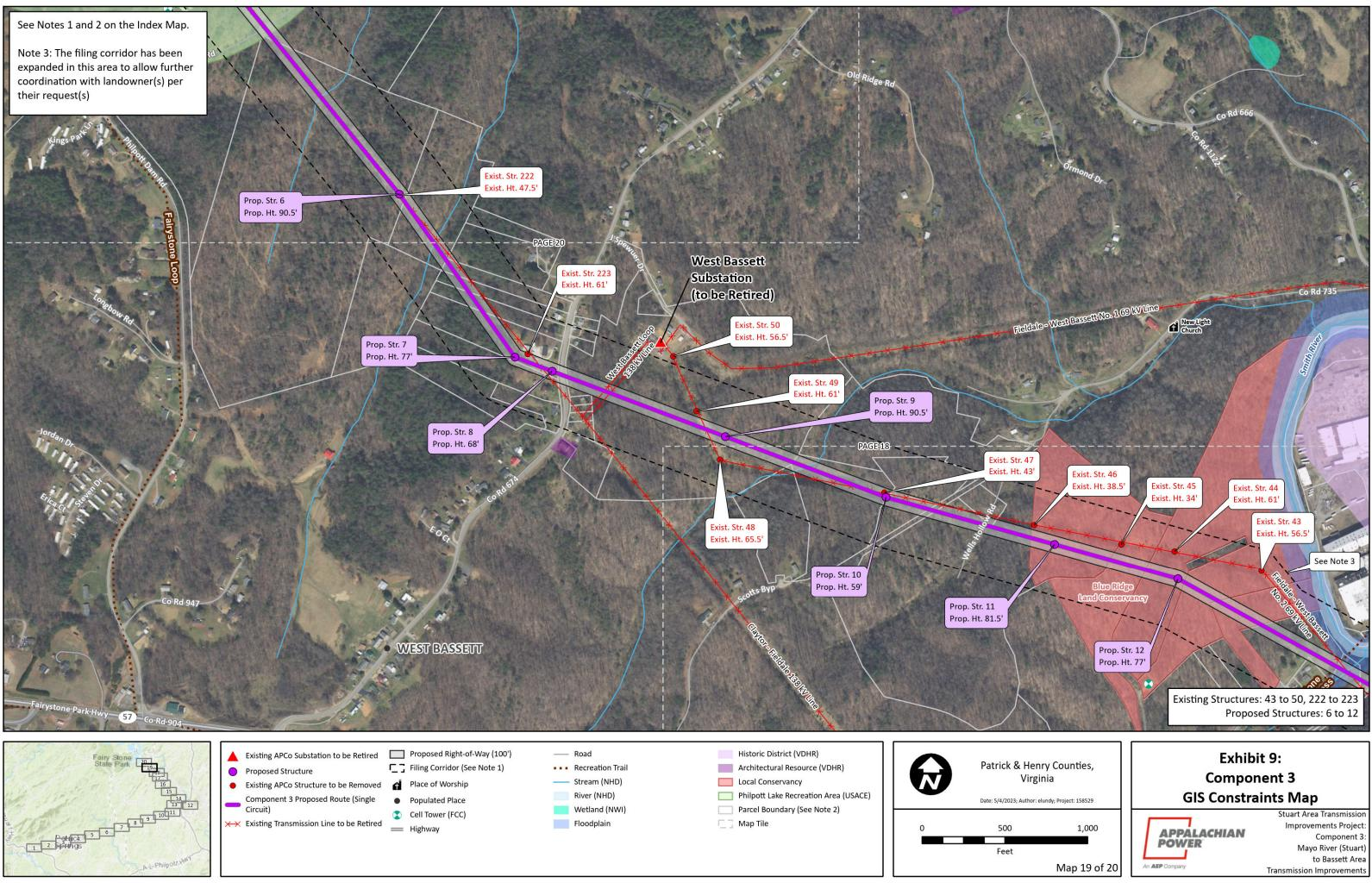
Exhibit 9:










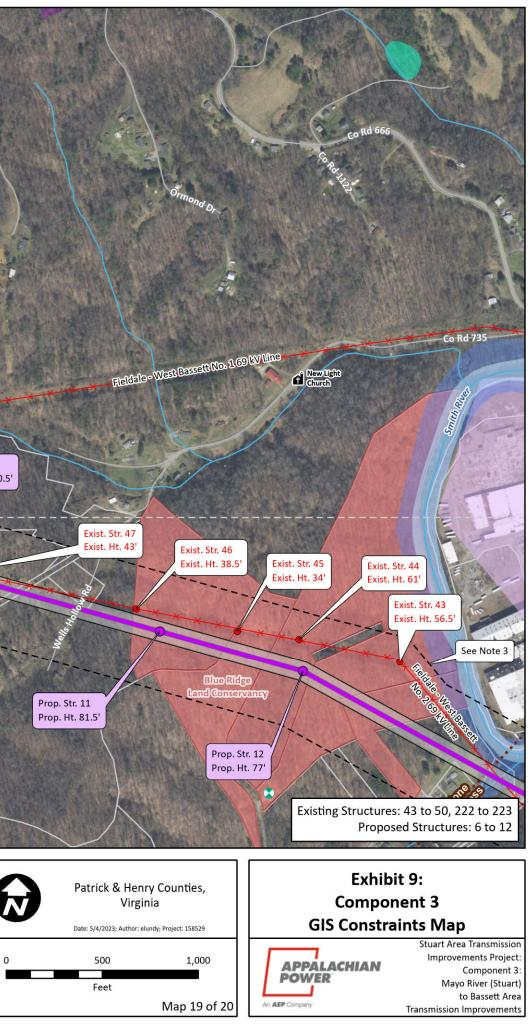


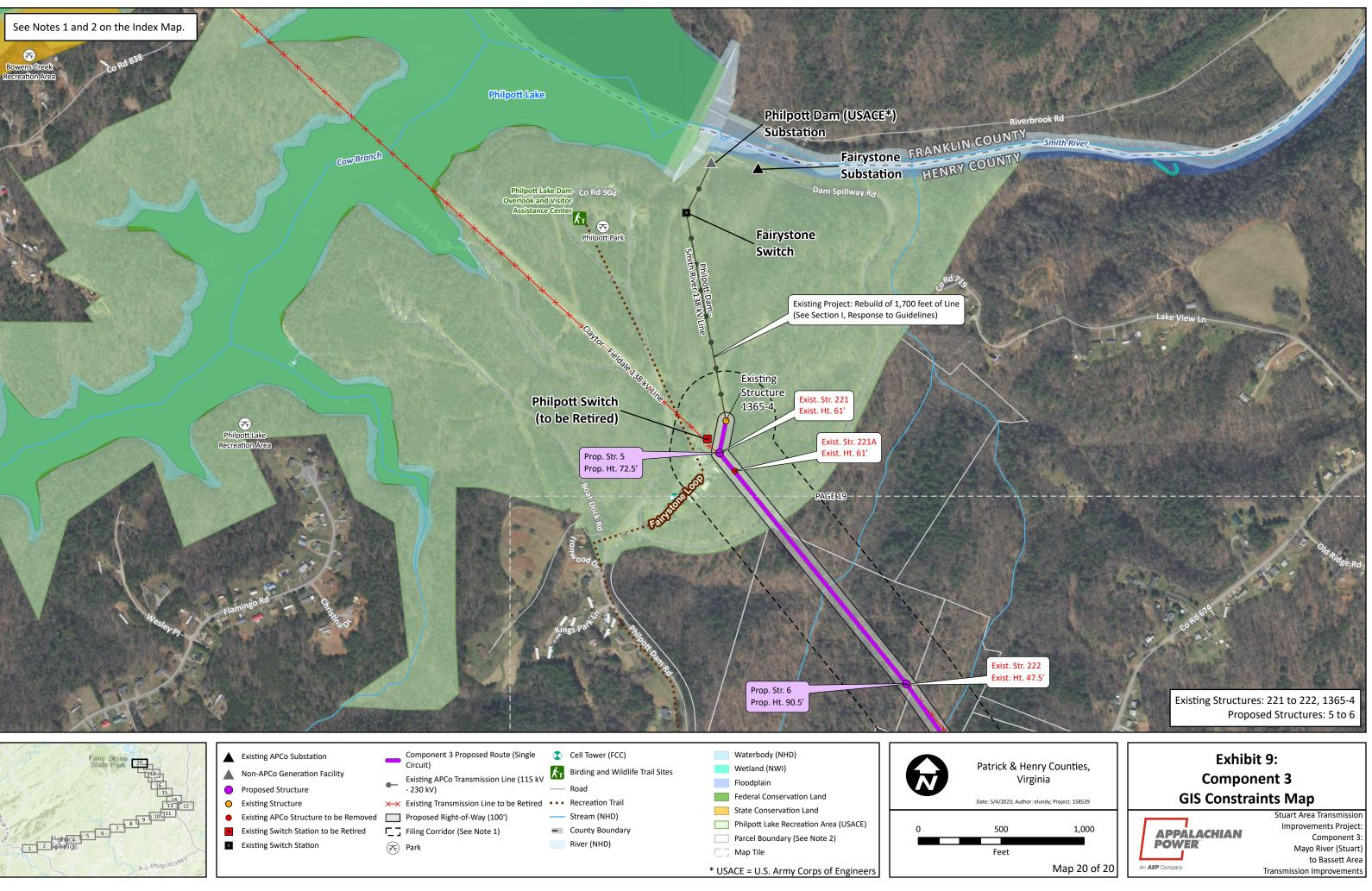














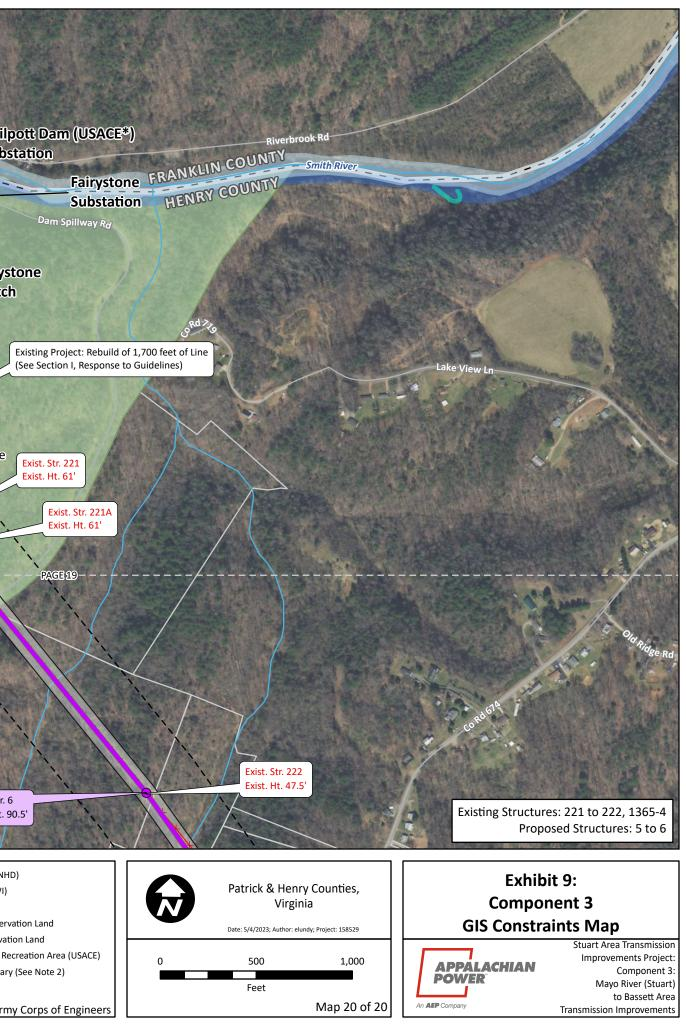
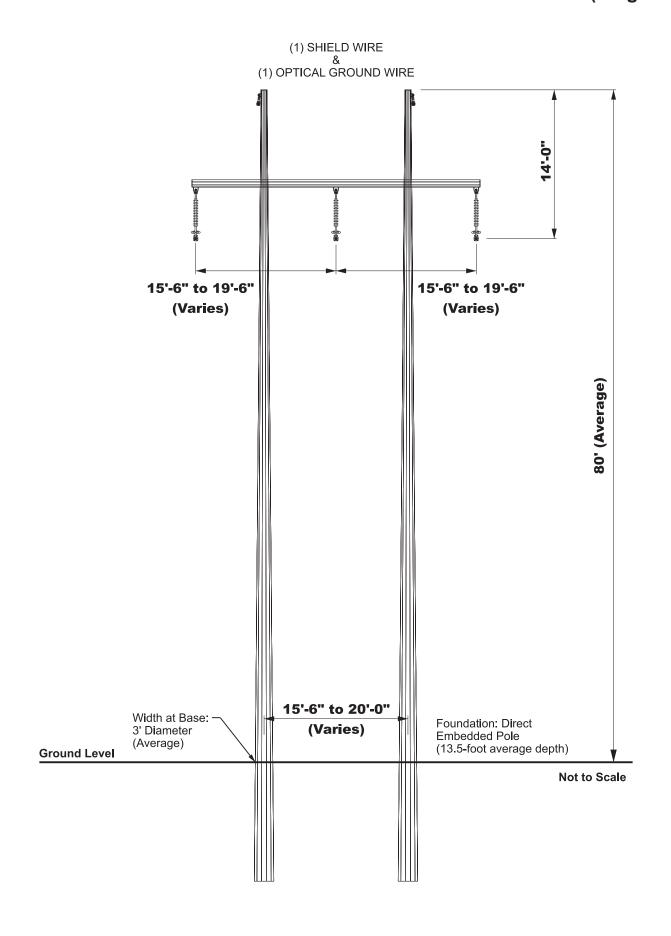
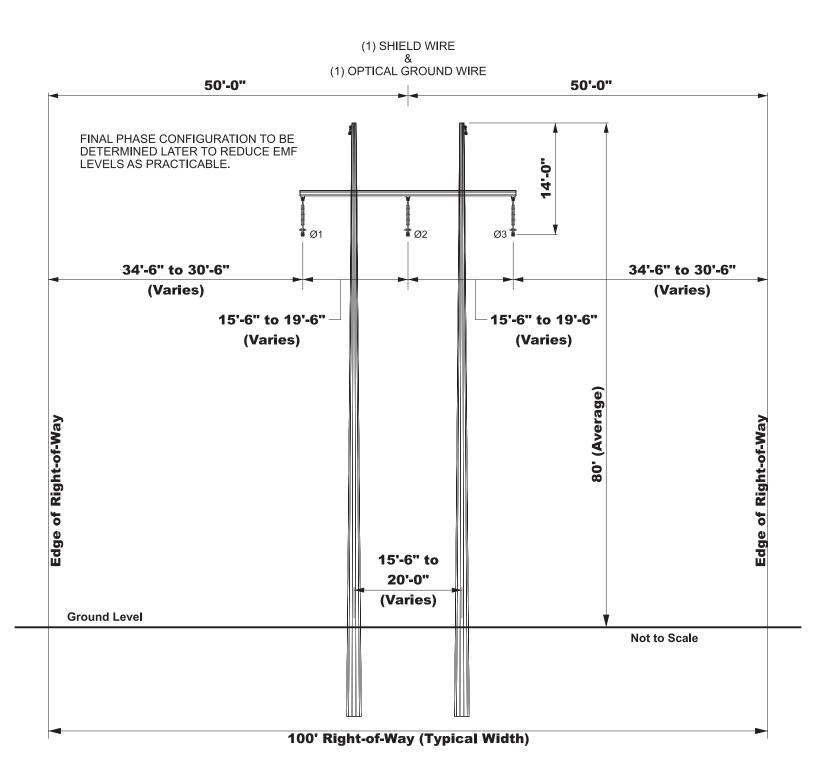


Exhibit 10: Proposed 138-kV Steel H-Frame (Single Circuit)





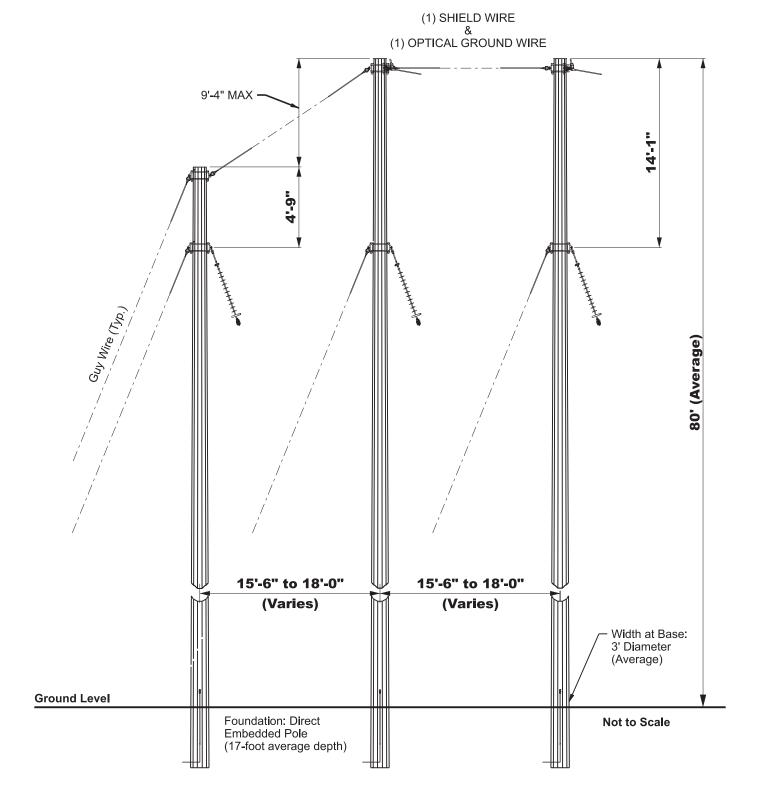


COMPARABLE EXISTING STRUCTURE PHOTOGRAPH

Note: The proposed material for the typical structure will be galvanized steel with a dulled finish (as shown above)

Exhibit 11: Proposed 138-kV Steel Three-Pole Running Angle (Single Circuit)

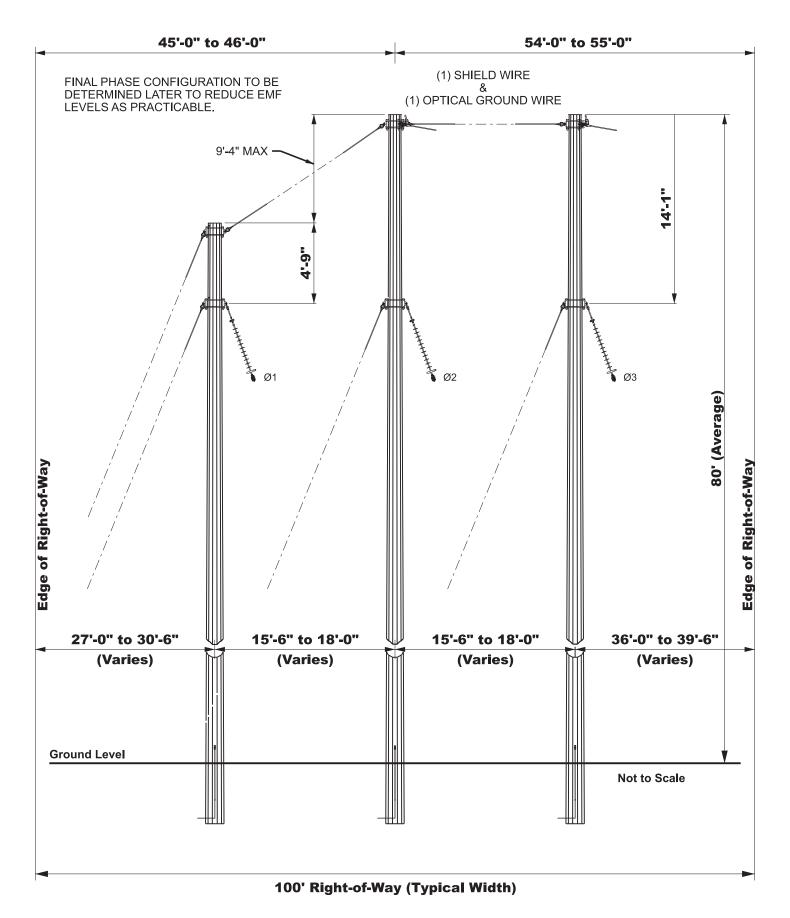
TYPICAL SCHEMATIC



PROPOSED 138-kV TRANSMISSION STRUCTURES (Page 1 of 3) STEEL THREE-POLE RUNNING ANGLE (Single Circuit)

EXHIBIT 11

EXHIBIT 11 PROPOSED 138-kV TRANSMISSION STRUCTURES (Page 2 of 3) STEEL THREE-POLE RUNNING ANGLE (Single Circuit)



TYPICAL RIGHT-OF-WAY CROSS SECTION

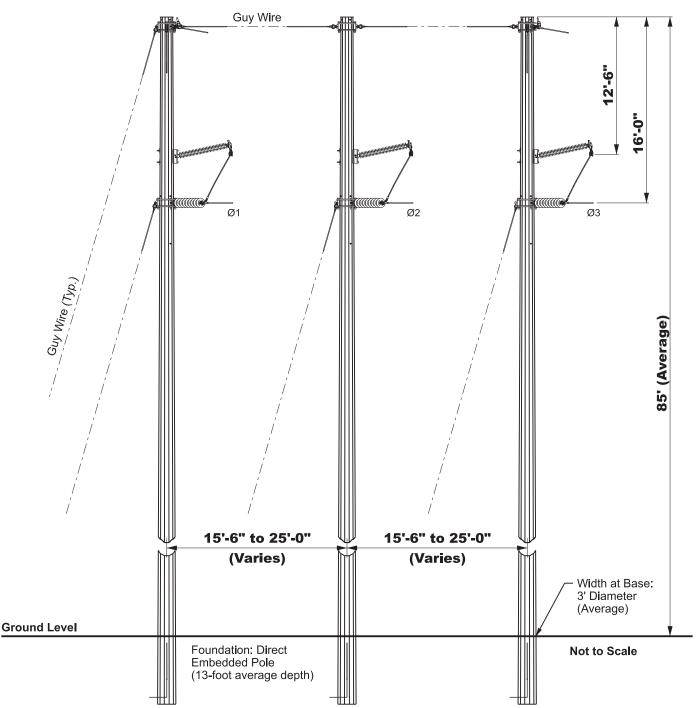


COMPARABLE EXISTING STRUCTURE PHOTOGRAPH

Note: The proposed material for the typical structure will be galvanized steel with a dulled finish (as shown above)

Exhibit 12: Proposed 138-kV Steel Three-Pole Dead-End (Single Circuit)

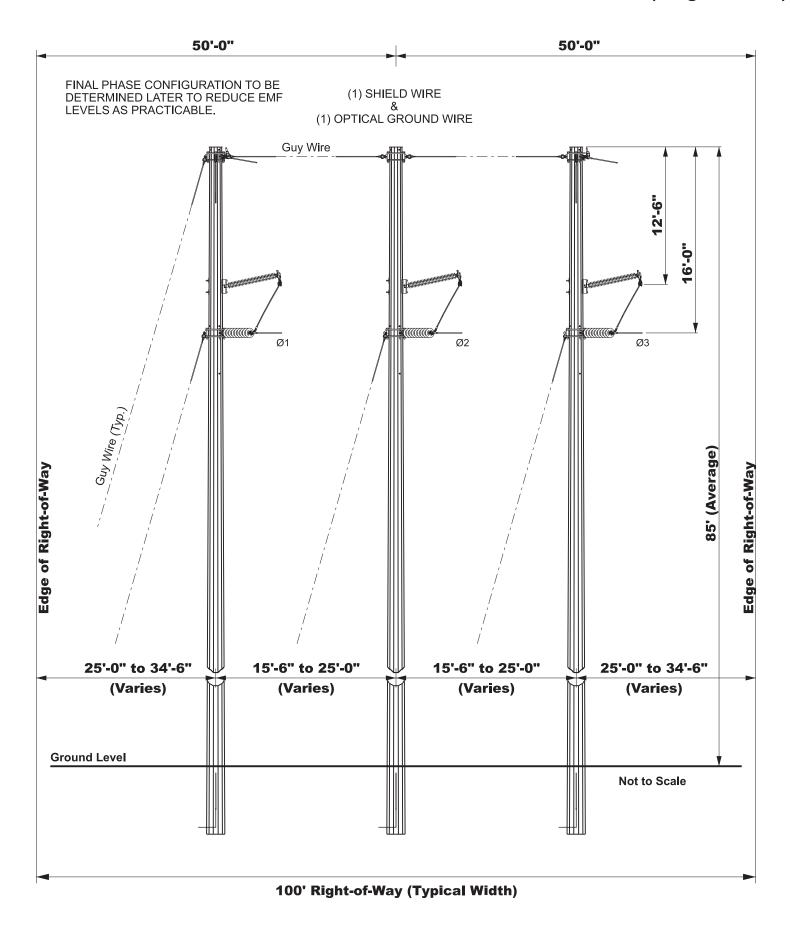
TYPICAL SCHEMATIC



(1) SHIELD WIRE & (1) OPTICAL GROUND WIRE

EXHIBIT 12 PROPOSED 138-kV TRANSMISSION STRUCTURES (Page 1 of 3) STEEL THREE-POLE DEAD-END (Single Circuit)

EXHIBIT 12 PROPOSED 138-kV TRANSMISSION STRUCTURES (Page 2 of 3) STEEL THREE-POLE DEAD-END (Single Circuit)



TYPICAL RIGHT-OF-WAY CROSS SECTION



COMPARABLE EXISTING STRUCTURE PHOTOGRAPH

Note: The proposed material for the typical structure will be galvanized steel with a dulled finish (as shown above)

Exhibit 13: Proposed 138-kV Steel Monopole with Braced Posts (Single Circuit)

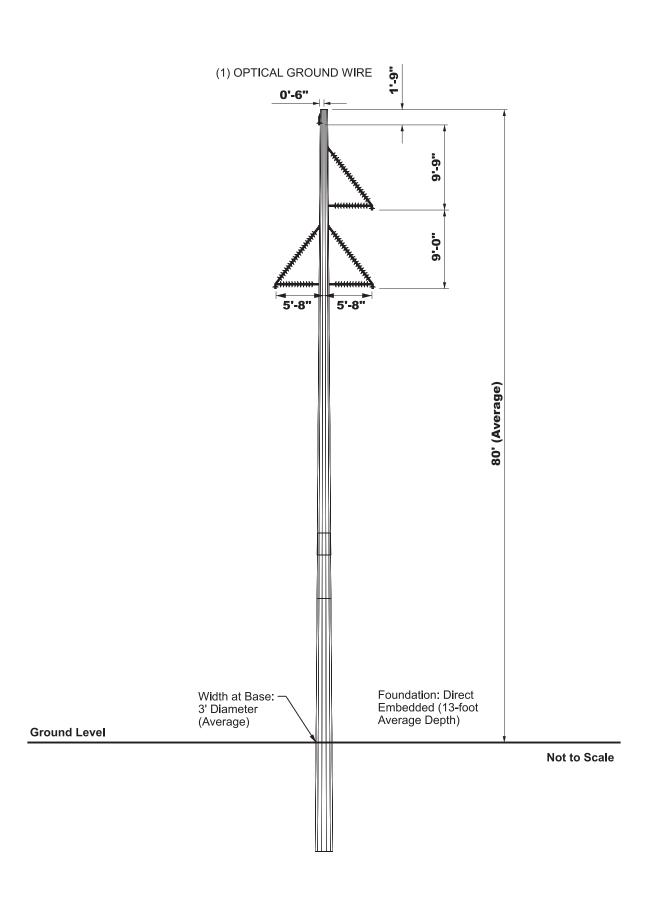
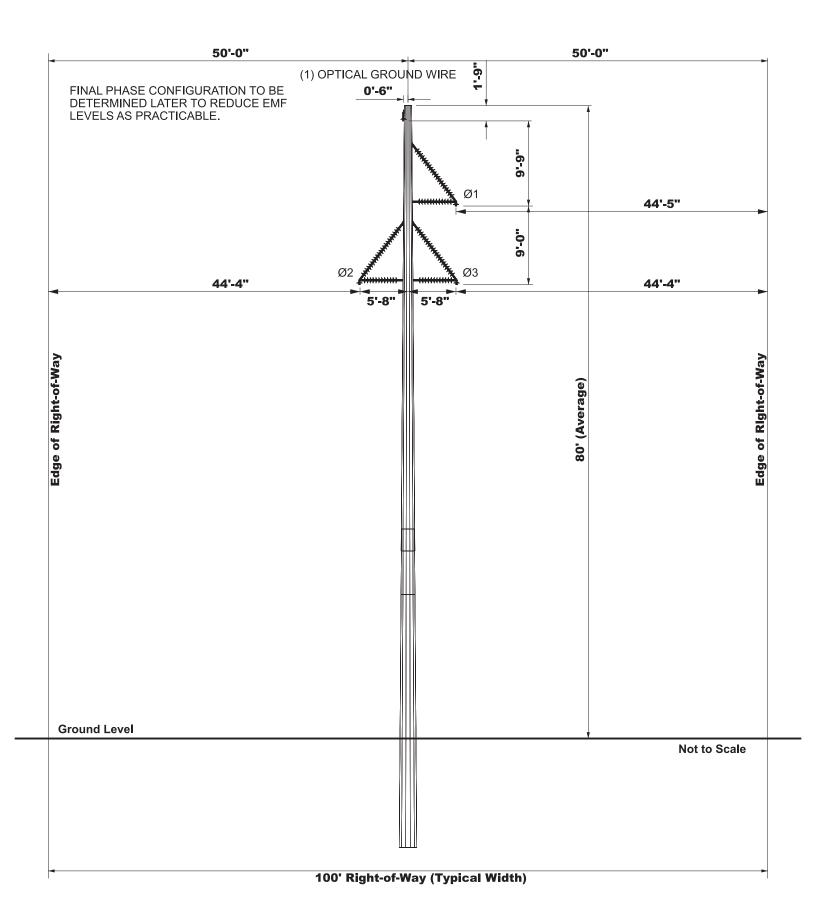


EXHIBIT 13 PROPOSED 138-kV TRANSMISSION LINE STRUCTURES (Page 1 of 3) STEEL MONOPOLE WITH BRACED POSTS (Single Circuit)



TYPICAL RIGHT-OF-WAY CROSS SECTION

EXHIBIT 13



COMPARABLE EXISTING STRUCTURE PHOTOGRAPH

Note: The proposed material for the typical structure will be galvanized steel with a dulled finish (as shown above)

Exhibit 14: Proposed 138-kV Steel Monopole Running Angle (Single Circuit)

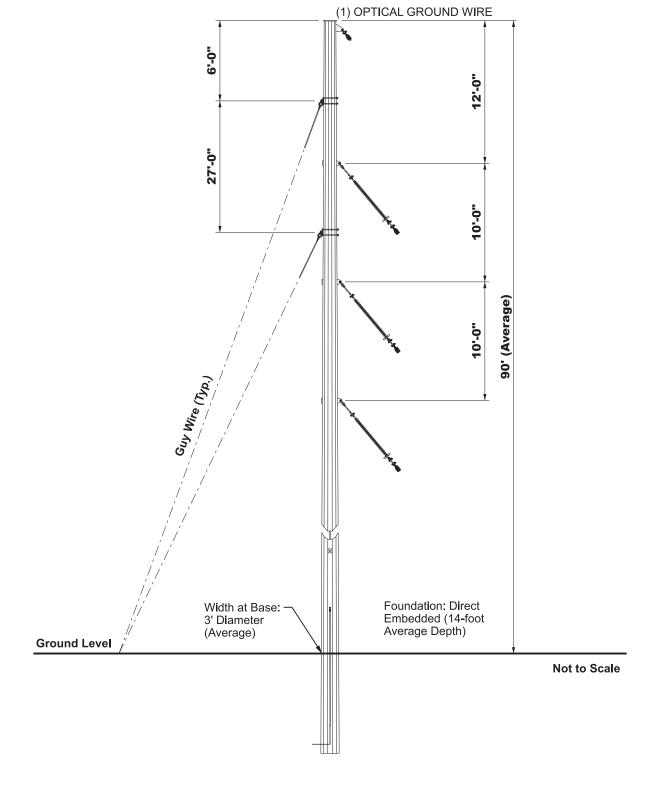
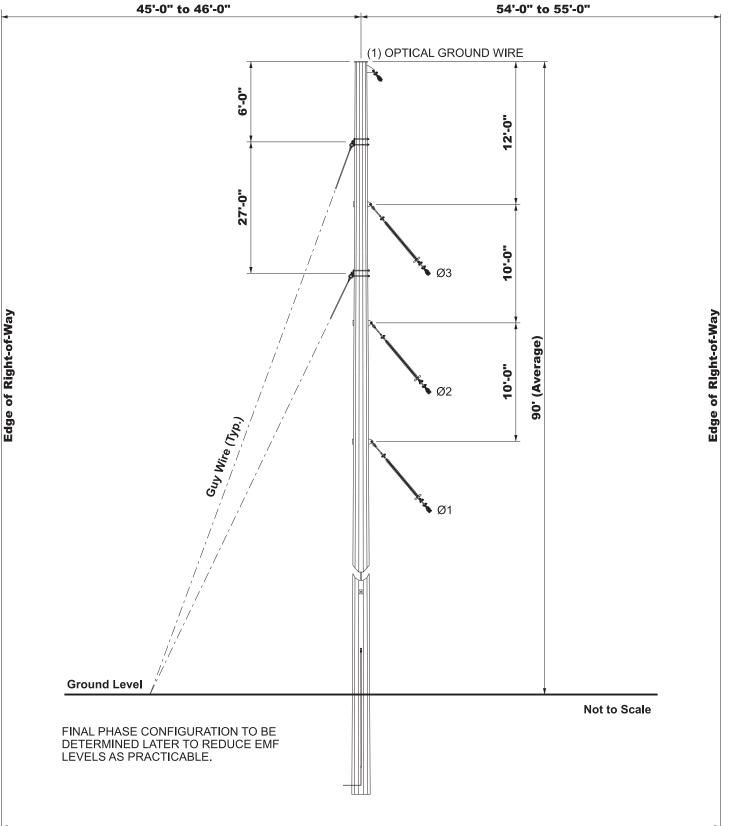


EXHIBIT 14 PROPOSED 138-kV TRANSMISSION LINE STRUCTURES (Page 1 of 3) STEEL MONOPOLE RUNNING ANGLE (Single Circuit)

TYPICAL SCHEMATIC

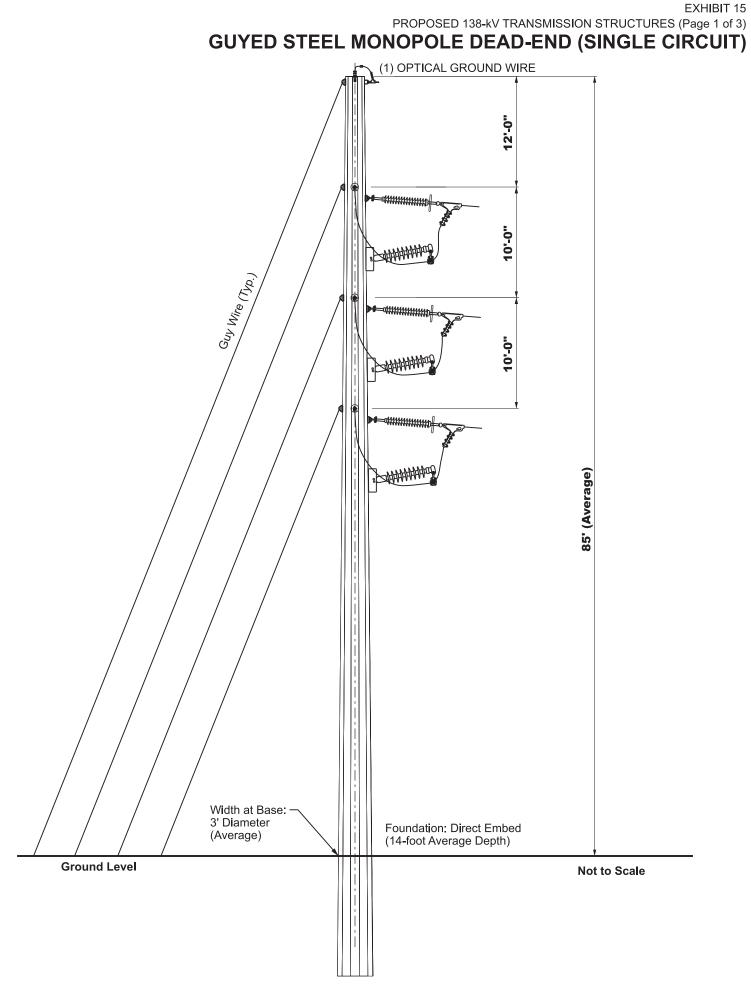


100' Right-of-Way (Typical Width)

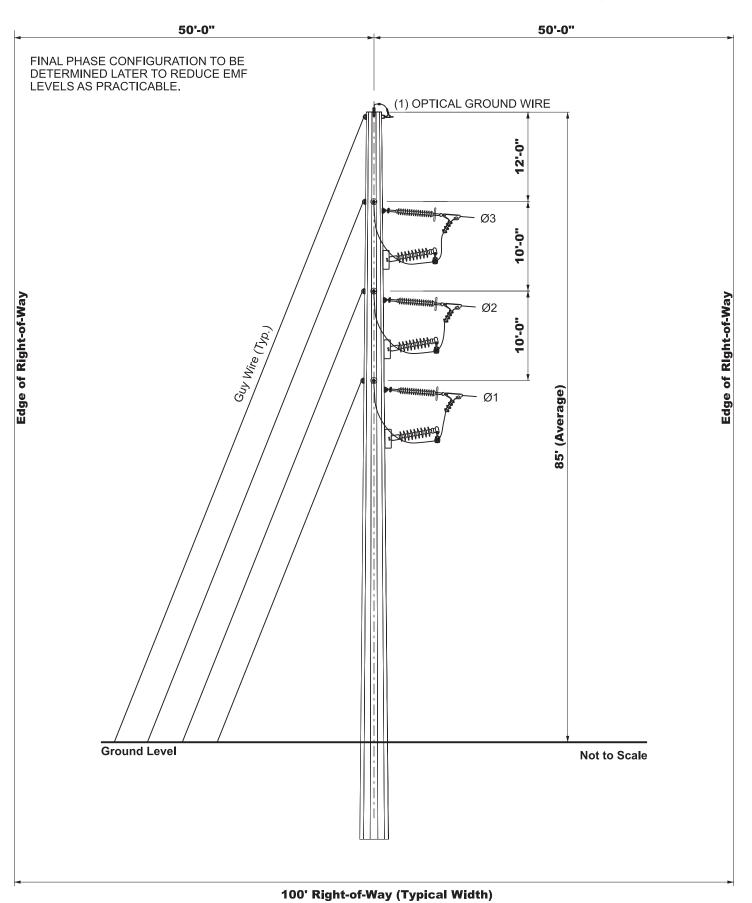


COMPARABLE EXISTING STRUCTURE PHOTOGRAPH


Exhibit 15: Proposed 138-kV Guyed Steel Monopole Dead-End (Single Circuit)



TYPICAL SCHEMATIC

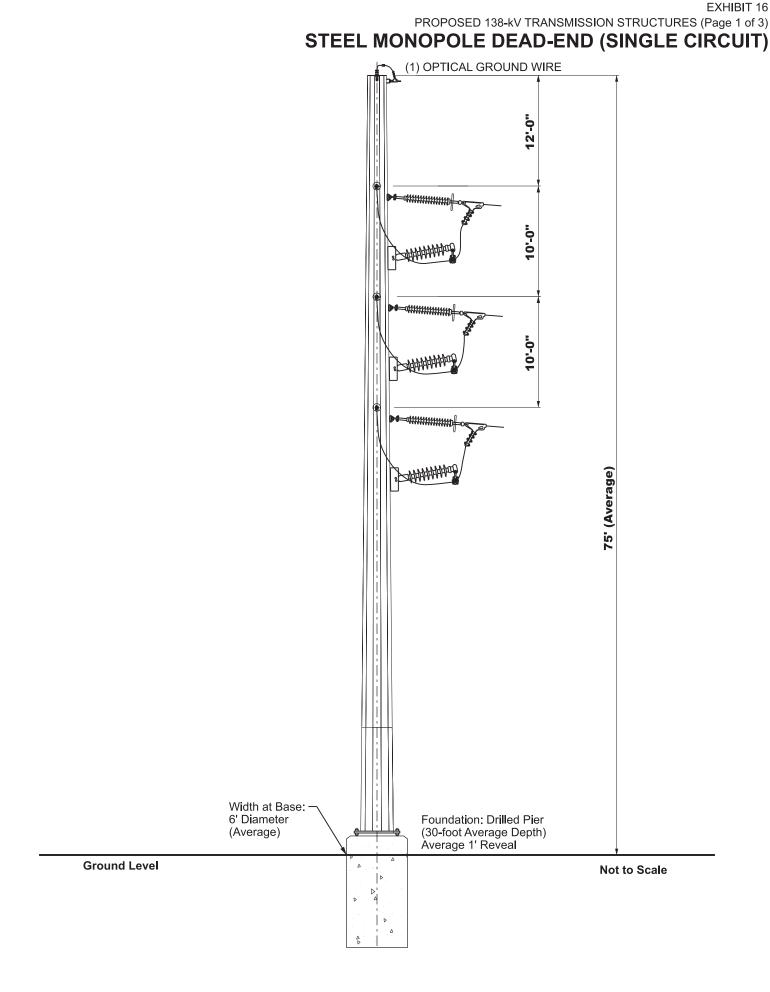


TYPICAL RIGHT-OF-WAY CROSS SECTION



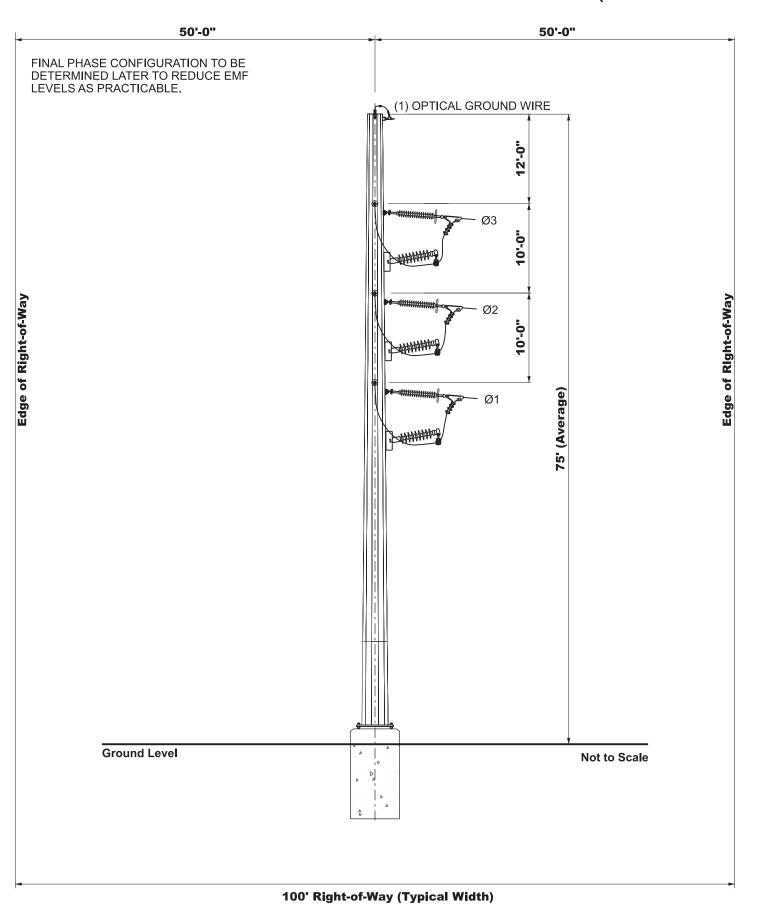
COMPARABLE EXISTING STRUCTURE PHOTOGRAPH

Exhibit 16: Proposed 138-kV Steel Monopole Dead-End (Single Circuit)




TYPICAL SCHEMATIC

EXHIBIT 16 PROPOSED 138-kV TRANSMISSION STRUCTURES (Page 2 of 3) STEEL MONOPOLE DEAD-END (SINGLE CIRCUIT)

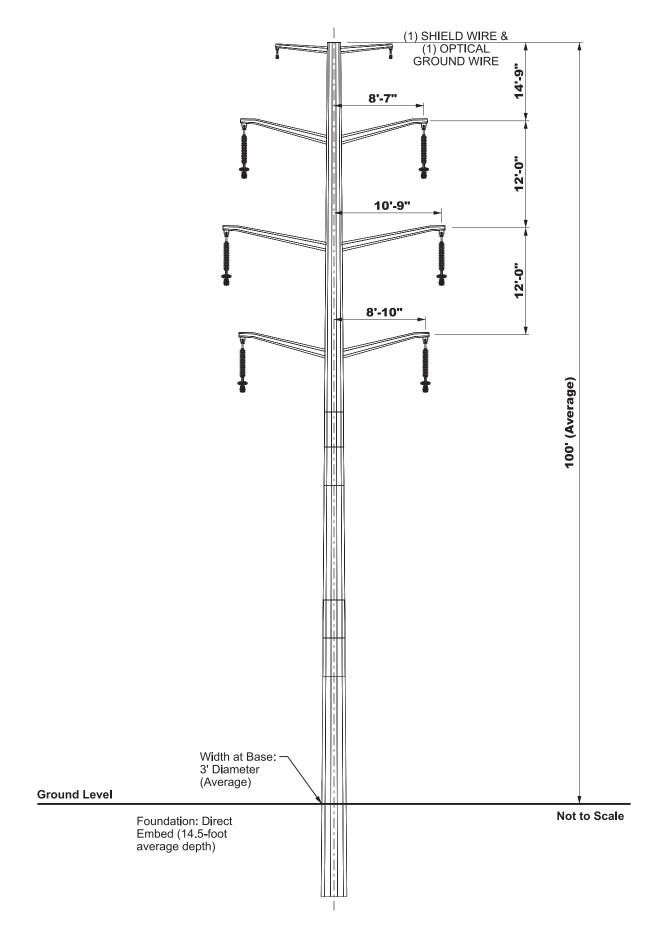


TYPICAL RIGHT-OF-WAY CROSS SECTION



COMPARABLE EXISTING STRUCTURE PHOTOGRAPH

Exhibit 17: Proposed 138-kV Steel Monopole Tangent with Davit Arms (Double Circuit)



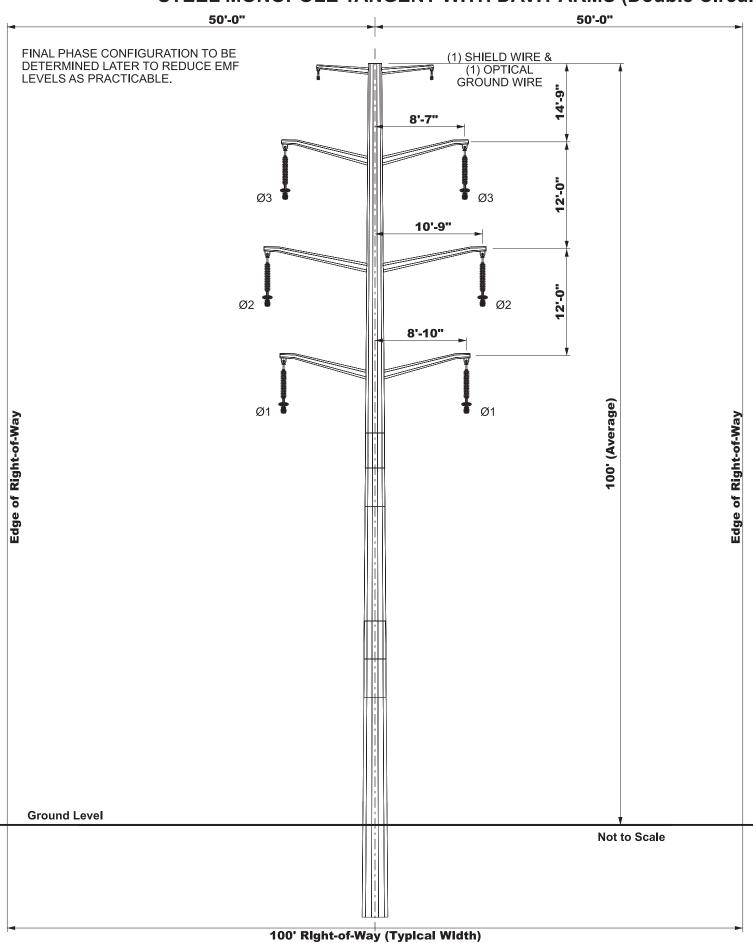
PROPOSED 138-kV TRANSMISSION STRUCTURES (Page 1 of 3) STEEL MONOPOLE TANGENT WITH DAVIT ARMS (Double Circuit)

EXHIBIT 17

TYPICAL SCHEMATIC

EXHIBIT 17





TYPICAL RIGHT-OF-WAY CROSS SECTION



COMPARABLE EXISTING STRUCTURE PHOTOGRAPH

Exhibit 18: Proposed 138-kV Steel Monopole Dead-End with Davit Arms (Double Circuit)



10'-4"

15'-6"

10'-9"

0

(A)=

Width at Base: -6' Diameter (Average)

Foundation: Concrete

Pier (30-foot average depth)

Average 1' Reveal

Ground Level

PROPOSED 138-kV TRANSMISSION STRUCTURES (Page 1 of 3)

13'-0"

13'-0"

100' (Average)

Not to Scale

TYPICAL SCHEMATIC

D

Å

6

PROPOSED 138-kV TRANSMISSION STRUCTURES (Page 2 of 3) STEEL MONOPOLE DEAD-END WITH DAVIT ARMS (Double Circuit)

50'-0"

Edge of Right-of-Way

FINAL PHASE CONFIGURATION TO BE (1) SHIELD WIRE & DETERMINED LATER TO REDUCE EMF (1) OPTICAL GROUND WIRE LEVELS AS PRACTICABLE. 16'-0" 10'-4" Ø3 Ø3 0 13'-0" 15'-6" Ø2 Ø2 3'-0" 10'-9" Ø1 Ø1 100' (Average) Edge of Right-of-Way **Ground Level** Not to Scale D

50'-0"

100' Right-of-Way (Typical Width)

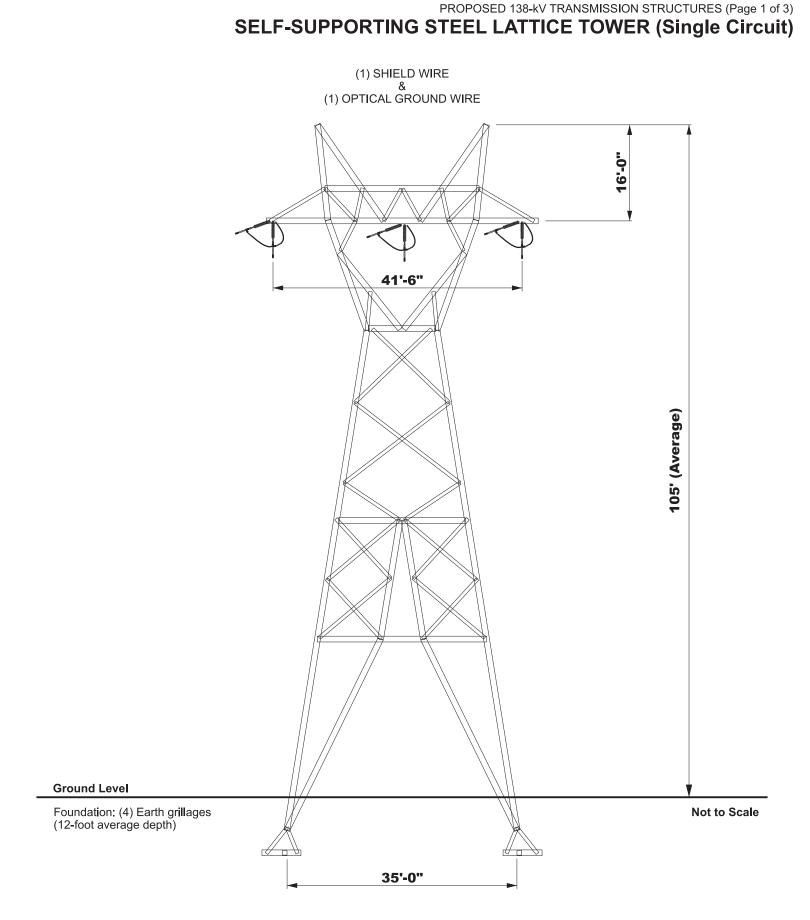
TYPICAL RIGHT-OF-WAY CROSS SECTION

EXHIBIT 18 PROPOSED 138-kV TRANSMISSION STRUCTURES (Page 3 of 3) STEEL MONOPOLE DEAD-END WITH DAVIT ARMS (Double Circuit)



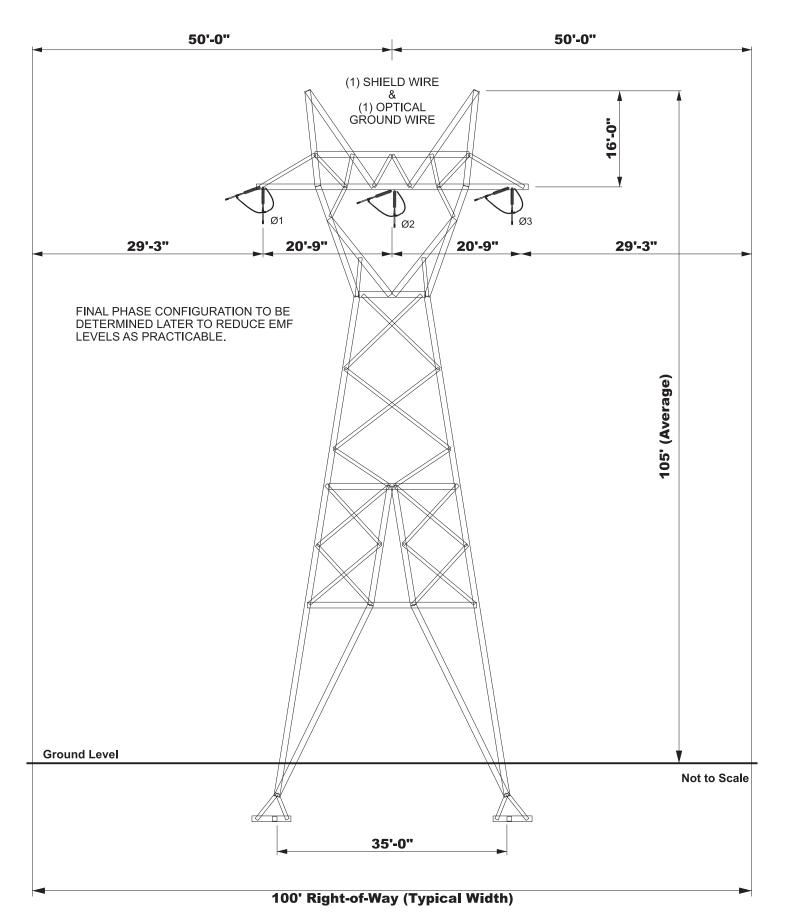
COMPARABLE EXISTING STRUCTURE PHOTOGRAPH

Exhibit 19: Proposed 138-kV Self-Supporting Steel Lattice Tower (Single Circuit)




TYPICAL SCHEMATIC

EXHIBIT 19



TYPICAL RIGHT-OF-WAY CROSS SECTION



COMPARABLE EXISTING STRUCTURE PHOTOGRAPH

Exhibit 20: Existing Structure Photographs



Component 1: Mayo River (Stuart) to Willis Gap Transmission Improvements

Existing City of Danville's Pinnacles - Hydro 69-kV Line H-Frame



Component 2: Mayo River (Stuart) to Floyd Transmission Improvements

Existing Floyd - Stuart 69-kV Line H-Frame

EXHIBIT 20 EXISTING STRUCTURE PHOTOGRAPHS (TO BE REMOVED) PAGE 3 0F 8



Component 3: Mayo River (Stuart) to Bassett Area Transmission Improvements

Existing Fieldale - Stuart 69-kV Line Monopole with Cross Arms

EXHIBIT 20 EXISTING STRUCTURE PHOTOGRAPHS (TO BE REMOVED) PAGE 4 0F 8

Component 3: Mayo River (Stuart) to Bassett Area Transmission Improvements



Existing Fieldale - West Bassett No. 1 69-kV Line Monopole with Post Insulators and Cross Arms

Component 3: Mayo River (Stuart) to Bassett Area Transmission Improvements




Existing Fieldale - West Bassett No. 1 69-kV Line H-Frame

Component 3: Mayo River (Stuart) to Bassett Area Transmission Improvements



Existing Fieldale - West Bassett No. 2 69-kV Line H-Frame



Component 3: Mayo River (Stuart) to Bassett Area Transmission Improvements

Existing Claytor - Fieldale 138-kV Line H-Frame

EXHIBIT 20 EXISTING STRUCTURE PHOTOGRAPHS (TO BE REMOVED) PAGE 8 0F 8

Component 3: Mayo River (Stuart) to Bassett Area Transmission Improvements

Existing Claytor - Fieldale 138-kV Line (Left) and Fieldale - West Bassett No. 2 69-kV Line (Right) H-Frames